

CITY OF OKEECHOBEE CITY COUNCIL REGULAR MEETING JUNE 16, 2020 LIST OF EXHIBITS

Draft Minutes	June 16, 2020
Exhibit 1	Disposal of obsolete and surplus equipment
Exhibit 2	Purchase of Opticom Preemption Kits for the Fire Department
Exhibit 3	Ordinance No. 1211, Alcohol Sales on Sunday
Exhibit 4	Ordinance No. 1213, Rezoning Petition No. 20-001-R
Exhibit 5	Ordinance No. 1214, Rezoning Petition No. 20-002-R
Exhibit 6	Okeechobee Main Street request for signs in Park #5 for the Cattle Drive Sculpture
Exhibit 7	Rescind surplus Fire Engine
Exhibit 8	Renewal of Public Risk Management Group Health Insurance
Exhibit 9	Addendum No. 3 to contract for medical services
Exhibit 10	Update of EMS budgeted services
Exhibit 11	Fire Services Discussion



CITY OF OKEECHOBEE, FLORIDA JUNE 16, 2020, REGULAR CITY COUNCIL MEETING DRAFT SUMMARY OF COUNCIL ACTION

I. CALL TO ORDER

Mayor Watford called the regular meeting of the City Council for the City of Okeechobee to order on Tuesday, June 16, 2020, at 6:00 P.M. in the Council Chamber, located at 55 Southeast 3rd Avenue, Room 200, Okeechobee, Florida. Pursuant to Executive Order No. 20-69 issued by Governor DeSantis on March 20, 2020, and extended by Executive Order No. 20-139 effective June 5, 2020, the meeting was conducted utilizing communications media technology (CMT) as provided by Florida Statutes 120.54(5)(b)2, by means of Zoom.com Meeting ID 2459713294. The Host computer was operated by Executive Assistant Brock. The audio file is retained as a permanent record¹. The invocation was offered by Mayor Watford, followed by the Pledge of Allegiance led by Council Member Keefe.

II. ATTENDANCE

City Clerk Lane Gamiotea called the roll. Mayor Dowling R. Watford, Jr., Council Members Wes Abney, Monica Clark, Bob Jarriel and Bobby Keefe were present in the Chamber.

CITY STAFF: City Attorney John Fumero, City Administrator Marcos MontesDeOca, Police Chief Bob Peterson, Fire Chief Herb Smith, Public Works Director David Allen, Deputy City Clerk Bobbie Jenkins, and Executive Assistant Robin Brock were also present in the Chamber.

III. AGENDA AND PUBLIC COMMENTS

- **A.** Mayor Watford asked whether there were any agenda items to be added, deferred, or withdrawn; New Business Item VII.G. was added.
- B. Council Member Abney moved to adopt the agenda as amended; seconded by Council Member Jarriel.

VOTE: Ayes-Mayor Watford, Council Members Abney, Clark, Jarriel, and Keefe. Nays-none. Motion Carried.

C. Clerk Gamiotea advised there were no agenda item forms or comment cards submitted for public participation for any issues not on the agenda.

IV. PROCLAMATIONS AND PRESENTATIONS

On behalf of the City, Mayor Watford presented Mr. William Saum, who was accompanied by his wife Gail and several family members, with a framed retirement certificate which read "Whereas, Mr. William J. Saum, fondly known as Bill, began his public service career in the Street Division of the Public Works Department as a Motor Equipment Operator on April 24, 1981. The notes from his April 13, 1981, interview with Director L.C. Fortner provided him as the top applicant based on his seven years' experience in driving tractors, three and a half years' experience in lawn maintenance, and two months experience driving trucks; and Whereas, on October 2, 1982, a request to transfer to the Police Department to fill a Dispatcher position was approved by Chief Mobley. Then on May 27, 1985, his title changed to Patrolman Trainee, as the City Police Department sponsored Bill to enroll in the Police Academy at the Indian River Community College. He attended from October 7, 1985, until achieving his lifelong goal of becoming a Police Officer on December 18, 1985. He proudly served as an Officer assigned to the Road Patrol until June 30, 1997, when he transferred to the Detective Division for the remainder of his tenure. His commendable professionalism as a Detective and Department Liaison for several Neighborhood Watch Programs is evidenced by the many letters of commendation and correspondences of appreciation issued from the Office of the State Attorney and citizens of the community; and Whereas, education has been an important key to Bill's leadership.

ITEM A. OF PROCLAMATIONS AND PRESENTATIONS CONTINUED: During his 35 years as an Officer he obtained 132 certificates of completion for attending seminars, conferences, training, and continuing education classes; and Whereas, being admired by his co-workers as impartial and fair, Bill was selected to represent the Department on the City-wide Employee Grievance Committee for many years, serving from 1990 to 1995, 2002 to 2006, 2009, 2010, and 2014 to 2016; and Whereas, during his 38 years in the Police Department, Bill served under the guidance of Police Chief Larry Mobley, Rehmund Farrenkopf, Dennis Davis, and Robert Peterson; all of whom have described him as an asset to the City due to his dedication and willingness to go above and beyond to care for the wellbeing of the citizens and his fellow Officers. Now, Therefore, this Certificate is being presented this 16th day of June, 2020, upon 39 years of faithful public service, in recognition of Bill's Retirement as of June 30, 2020. Retirement is a time to look back with admiration and look forward with anticipation. Your City family wishes you all the best on your next chapter!"

Police Chief Peterson shared a fond story about Detective Saum's introduction to becoming certified with the breathalyzer, followed by a prideful presentation of his retirement badge. Detective Sergeant Taylor then lead the majority of the Police Department members in presenting him with a large acrylic plaque featuring the City police badge, the historic and new police patches, and his dates of service.

V. CONSENT AGENDA

A motion was made by Council Member Keefe to approve the consent agenda items A through C [May 19, 2020, and June 2, 2020, Regular Meeting Minutes; May 2020 Warrant Register in the amounts: General Fund \$442,683.88, Public Facilities Improvement Fund \$15,164.44, Capital Improvement Projects Fund \$15,327.70, and Law Enforcement Special Fund \$75.00 (the complete list is included in the minute file); Temporary Maintenance Easement located at 703 Southwest 6th Street, as provided in Exhibit 1]; seconded by Council Member Clark.

VOTE: Ayes-Mayor Watford, Council Members Abney, Clark, Jarriel, and Keefe. Nays-none. Motion Carried.

VI. MAYOR WATFORD OPENED THE PUBLIC HEARING AT 6:29 P.M.

A motion was made by Council Member Clark, and seconded by Council Member Keefe, to adopt proposed Ordinance No. 1212, regarding Comprehensive Plan Small Scale Future Land Use (FLU) Map Amendment Application No. 20-002-SSA, submitted by Loumax Development, Inc. on behalf of the property owner Nemec Children's Trust, reclassifying approximately 2.87 acres located in the 500 to 600 blocks along Southwest (SW) 7th Avenue (AVE), from Single Family Residential (SFR) and Multi-Family Residential (MFR) to Industrial (IND) [as provided in Exhibit 2; Legal Description: All of Blocks 190 and 191, OKEECHOBEE, Plat Book (PB) 5, Page (PG) 5, public records of Okeechobee County, Florida (FL); together with a portion of the FL East Coast Railway Company right-of-way (ROW), since abandoned, and of North Curve Street (ST), since abandoned, as shown on Plat of FIRST ADDITION TO OKEECHOBEE, FL, as recorded in PB 5, PG 6, of the public records of Okeechobee County, FL, and being more particularly described as follows: Commence at the intersection of the North ROW line of SW 6th ST with the West ROW of SW 7th AVE; thence North 00°08'53" West along the West ROW line of said SW 7th AVE, a distance of 76.17-feet (FT) to the point of beginning (POB); thence South 89°49'42" West, a distance of 199.99-FT to the intersection with the northerly extension of the West line of Block 251 of said Plat of FIRST ADDITION TO OKEECHOBEE; thence North 00°08'48" West along said northerly extension a distance of 693.57-FT to the intersection with the westerly extension of the North ROW line of SW 4th ST; thence North 89°47'29" East along said westerly extension, a distance of 60.00-FT to the Northwest (NW) corner of SW 4th ST; thence South 00°08'48" East along the West ROW line of SW 4th ST, a distance of 100.00-FT to the NW corner of Lot 1, Block 190, OKEECHOBEE, according to the Plat thereof as recorded in PB 5, PG 5, of the public records of Okeechobee County, FL; said point being a point of curvature of a curve to the left and having for its elements, a central angle of 27°36'08 and a radius of 1,230.00-FT; thence Southeasterly along said curve, an arc distance of 592.55-FT to the Southeast (SE) corner of Block 191 of said Plat of OKEECHOBEE; thence South 00°08'53" East along the West ROW line of said SW 7th AVE, a distance of 23.65-FT to the POB].

ITEM A. OF PUBLIC HEARING CONTINUED: City Planning Consultant Mr. Ben Smith of LaRue Planning and Management Services presented the Planning Staff findings together with the Planning Board's review on May 21, 2020; both recommended denial. According to those findings, the Application was found to be inconsistent and incompatible with the Comprehensive Plan and adjacent uses. The current surrounding FLU designations are IND to the North, SFR to the East, and MFR to the South and West. The surrounding zoning districts are IND to the North, and Residential Multiple Family (RMF) to the East, South and West. The existing surrounding uses are an industrial manufacturing plant to the North; single family homes and vacant property to the East; a childcare facility to the South; vacant property and a proposed apartment complex to the West. The traffic impact statement provided an estimated 1,144 additional vehicle trips. Should the FLU Application be approved, it would be necessary to provide an additional assessment of the traffic impact on the adjacent streets and properties at the time of the site plan submission.

Mayor Watford opened the floor for public comment. The Applicant's Agent, Mr. Steve Dobbs of 1062 Jakes Way, Okeechobee, addressed the Council by explaining how traffic impact studies are formulated for IND uses. He championed for the Applicant's need for expansion, citing the business which is located immediately North of the subject property has been consistently growing for 19 years. He also referred to the five-page handout that he distributed prior to the meeting, which included the Applicant's plan to buffer the property. The Applicant's real estate agent, Mr. Jim Fowler, 470 SW 87th Terrace, Okeechobee, explained the property has been listed with an agent for approximately three years, but has been for sale for over 10 years. The current inconsistencies between the FLU and zoning maps for this property has made it difficult to sell. Mr. Fowler also championed for the Applicant by providing the number of employees the company retains, and the expected number of new positions the expansion will generate. He addressed the question of how the expansion will impact local traffic by explaining semi-trucks will no longer temporarily park along SW 7th AVE, but from the proposed loading docks on site. The Applicant, Loumax Development's President Mr. Neal Markus, 1110 Oysterwood ST, Hollywood, FL also provided a brief history of his business, and a current list of customers. Should the application not be approved, Mr. Markus anticipated he would have to relocate to another County that could accommodate his growing business.

Mayor Watford recessed the meeting at 7:20 P.M. due to CMT difficulties, and reconvened at 7:28 P.M.

Attorney Fumero responded to Mayor Watford's procedural question that to cure the issue of not reading the proposed Ordinance No. 1212 by title only prior to opening discussion, it should be done at this time: "AN ORDINANCE OF THE CITY OF OKEECHOBEE, FL; AMENDING THE CITY OF OKEECHOBEE COMPREHENSIVE PLAN, ORDINANCE NO. 635 AS AMENDED, BY REVISING THE FLU MAP ON CERTAIN TRACTS OF LAND MORE PARTICULARLY DESCRIBED HEREIN FROM SFR AND MFR TO IND (APPLICATION NO. 20-002-SSA); PROVIDING FOR INCLUSION OF ORDINANCE AND REVISED FLU MAP IN THE COMPREHENSIVE PLAN; PROVIDING FOR CONFLICT; PROVIDING FOR SEVERABILITY; AND PROVIDING FOR AN EFFECTIVE DATE."

The discussion then turned to the possibility of amending the Code of Ordinances to allow manufacturing as a special exception in a heavy commercial zoning district. Planner Smith explained a text amendment could be an option, but it could create compatibility concerns within the zoning district. This particular industrial use may not have resulted in any complaints, but other uses may. Should the Council decide to explore and approve a text amendment, the Applicant would be required to submit a petition for a zoning change. Should the zoning change be approved, then he would petition the Board of Adjustments for a special exception, which may or may not be approved. It was also conveyed that should Mr. Markus sell the existing 1.60 site, any IND use could go into operation.

ITEM A. OF PUBLIC HEARING CONTINUED: Attorney Fumero explained the Council is required to establish for the record the basis for overturning the Planning Board's recommendation. The Council noted their findings accordingly: the Application is found to be consistent and compatible with the Comprehensive Plan as it does not increase density, it protects the uses and values of adjacent properties, there are adequate public facilities to serve the proposed use, and there are no environmental impacts.

VOTE: Ayes-Council Members Abney, Clark, Jarriel, and Keefe. Nays-Mayor Watford. Motion Carried.

MAYOR WATFORD CLOSED THE PUBLIC HEARING AT 7:50 P.M.

VII. NEW BUSINESS

- **A.** Mayor Watford explained the update on COVID-19 would not be provided as Mrs. Tiffany Collins had to leave due to the length of time the previous items had taken.
- B. Ms. Jennifer Codo-Salisbury, Central Florida Regional Planning Council (CFRPC) Deputy Director, presented the Council with an overview of the draft Economic Development Strategy and Disaster Resiliency Plan [as provided in Exhibit 3]. A project website has been created to allow the public to review and provide comments regarding the draft Plan, www.cfrpc.org/okeechobee-florida.

The top assets of Okeechobee were listed as Lake Okeechobee, location, quaintness, available land, and agriculture. The overall goal provided in the presentation was "strengthen and grow a resilient Okeechobee economy while improving the quality of life for all citizens."

Ms. Salisbury continued her presentation by providing the following detailed goals that will assist in achieving the overall goal. GOAL ONE-Support and expand opportunities for existing local and new businesses: A) Establish and expand partnerships between local business community and community/civic organizations to support the City's economic development efforts; B) Investigate funding opportunities to assist new and existing local businesses; C) Develop social media campaigns and community events highlighting local businesses; D) Increase collaboration with local, county, and regional economic development organizations, Main Street Programs, Chambers of Commerce, CareerSource, the CFRPC and other Stakeholder organizations; E) Collaborate with traditional and new partners to bring new businesses to the City; F) Investigate incentive opportunities for new businesses and retention of existing businesses; G) Promote the availability and use of the business incubator program at Indian River State College; H) Develop and implement a City-wide marketing plan to encourage existing businesses to invest in expansions and to attract new businesses; I) Coordinate with Florida Department of Transportation (FDOT), Heartland Regional Transportation Planning Organization, and other agencies to expand and enhance the transportation network in Okeechobee to provide improved access to commercial and industrial locations; J) Maintain an inventory of developable industrial land, free of significant development constraints to accommodate new development.

GOAL TWO-Support opportunities for the future workforce: A) Increase support for stronger K-12 education, vocational programs, workforce training and retraining, higher education, and other programs to meet needs of businesses, employees, and residents; B) Develop and maintain partnership with Indian River State College, CareerSource, and local businesses to implement job and education fairs; C) Encourage partnerships with local businesses and CareerSource to develop and implement training and internship programs; D) Encourage development of a mix of housing types to meet the needs of the community's workforce. Implement regular communication and collaboration with representatives of educational institutions and workforce development organizations.

GOAL THREE-Support Okeechobee's outdoor adventure and historic tourism: A) Consider formation of a Special Events Committee to develop new community events and promote existing events.

GOAL THREE OF NEW BUSINESS ITEM B. CONTINUED: B) Create a package of events like: Bass fishing tournament, Bird watching, BBQ competition, and other events on Lake Okeechobee; C) Investigate possibilities for repurposing buildings in downtown; D) Create a Historic Downtown Map to be linked to various websites and historical forums for use by visitors and residents; E) Use the City's murals and Florida Story Map to encourage visitors to explore Okeechobee; F) Coordinate with Visit Central Florida and develop a video storytelling of Okeechobee; G) Market and publicize special events and recreational opportunities through social media platforms and the City website as well as stakeholder and partner websites and social media pages; H) Consider using Florida Story to create a walking tour of downtown; I) Develop wayfinding or locational signage for areas of interest.

GOAL FOUR-Support quality of life: A) Support and maintain recreational amenities, areas, and opportunities including walkable neighborhoods, playgrounds, and parks; B) Encourage new development that includes aesthetic quality and safety features; C) Consider creation of a Revitalization Committee to address property maintenance and improvements and effective code enforcement policies; D) Encourage development of affordable housing options; E) Partner with economic development and other organizations to promote City amenities, events, recreational opportunities, and downtown businesses.

GOAL FIVE-Celebrate Lake Okeechobee by promoting Okeechobee as a destination location: A) Promote Ecotourism; B) Promote existing events and create new special events in the City; C) Implement branding; D) Partner with Visit Florida and Destination Lake Okeechobee to promote the City of Okeechobee.

GOAL SIX-Fund Strategic Public Investment: A) Ensure and evaluate availability of infrastructure to support new businesses; B) Continue communication and coordination with the state and federal agencies for new updates and opportunities; C) Review sidewalk network and parking challenges; D) Explore grant funding opportunities for capital infrastructure improvements; E) Support the FDOT "Complete Streets" and "Context Classification" programs to improve roadway conditions serving properties along the corridors.

GOAL SEVEN-Emphasize Strategies the City and its partners will take to ensure that Okeechobee is equipped to address current and future challenges: A) Educate and engage residents about risk reduction and preparedness so they can be self-sufficient for at least 7 to 14 days after a major event; B) Develop additional pathways to employment and the delivery of financial tools to support our most vulnerable residents; C) Cultivate leadership, stewardship, and equity with young residents; D) Reduce health and wellness disparities across neighborhoods; E) Equip government with technology and data to increase situational awareness and expedite post-disaster recovery; F) Grow public, private, and philanthropic partnerships increasing resources dedicated to building resilience.

Through the Florida Department of Economic Opportunity Community Planning Technical Assistance Grant the City was awarded, the CFRPC will assist in the implementation of the Plan by identifying any inconsistencies between the FLU and Zoning Maps; draft amendments to support economic development; draft an economic development element for the Comprehensive Plan; draft Land Development Regulation amendments to address disaster resiliency, while also drafting amendments to address signs; and schedule future public meetings and hearings as needed. The Council thanked Ms. Salisbury for her presentation. **No official action was required or requested on this item**.

C. A motion was made by Council Member Jarriel and seconded by Council Member Clark to read proposed Ordinance No. 1213 by title only, regarding Rezoning Petition No. 20-001-R submitted by Loumax Development Inc. on behalf of the property owner Nemec Children's Trust, to rezone approximately 2.87 acres located in the 500 to 600 blocks along SW 7th AVE from RMF to IND [as provided in Exhibit 4; Legal Description. All of Blocks 190

ITEM C. OF NEW BUSINESS CONTINUED: and 191, OKEECHOBEE, PB 5, PG 5, public records of Okeechobee County, FL; together with a portion of the FL East Coast Railway Company ROW, since abandoned, and of North Curve ST, since abandoned, as shown on Plat of FIRST ADDITION TO OKEECHOBEE, FL, as recorded in PB 5, PG 6, of the public records of Okeechobee County, FL, and being more particularly described as follows: Commence at the intersection of the North ROW line of SW 6th ST with the West ROW of SW 7th AVE; thence North 00°08'53" West along the West ROW line of said SW 7th AVE, a distance of 76.17-FT to the POB; thence South 89°49'42" West, a distance of 199.99-FT to the intersection with the Northerly extension of the West line of Block 251 of said Plat of FIRST ADDITION TO OKEECHOBEE; thence North 00°08'48" West along said Northerly extension, a distance of 693.57-FT to the intersection with the Westerly extension of the North ROW line of SW 4th ST; thence North 89°47'29" East along said Westerly extension, a distance of 60.00-FT to the NW corner of SW 4th ST; thence South 00°08'48" East along the West ROW line of SW 4th ST, a distance of 100.00-FT to the NW corner of Lot 1, Block 190, OKEECHOBEE, according to the Plat thereof as recorded in PB 5, PG 5, of the public records of Okeechobee County, FL, said point being a point of curvature of a curve to the left and having for its elements, a central angle of 27°36'08 and a radius of 1,230.00-FT; thence Southeasterly along said curve, an arc distance of 592.55-FT to the SE corner of Block 191 of said Plat of OKEECHOBEE; thence South 00°08'53" East along the West ROW line of said SW 7th AVE, a distance of 23.65-FT to the POB].

VOTE: Ayes-Mayor Watford, Council Members Abney, Clark, Jarriel, and Keefe. Nays-none. Motion Carried.

Attorney Fumero read proposed Ordinance No. 1213 by title only as follows: "AN ORDINANCE OF THE CITY OF OKEECHOBEE, FL; AMENDING THE OFFICIAL ZONING MAP OF THE CITY OF OKEECHOBEE BY REZONING CERTAIN TRACTS OF LAND MORE PARTICULARLY DESCRIBED HEREIN, FROM RMF TO IND ZONING DISTRICT (PETITION NO. 20-001-R); AMENDING THE ZONING MAP ACCORDINGLY; PROVIDING FOR CONFLICT; PROVIDING FOR SEVERABILITY; AND PROVIDING FOR AN EFFECTIVE DATE."

Council Member Clark moved to approve the first reading, and set a Final Public Hearing date of July 7, 2020, for proposed Ordinance No. 1213; seconded by Council Member Jarriel.

Planner Smith provided the review of the Planning Staff Report and explained the Planning Board has recommended denial. This Petition is for the same property as the previous approved Public Hearing Item A, Ordinance No. 1212, Application No. 20-002-SSA. Mayor Watford opened the floor for questions or comments from the public; there was none.

VOTE: Ayes-Council Members Abney, Clark, Jarriel, and Keefe. Nays-Mayor Watford. Motion Carried.

A motion was made by Council Member Abney and seconded by Council D. Member Jarriel to read proposed Ordinance No. 1214 by title only, regarding Rezoning Petition No. 20-002-R submitted by the property owner Best Value Real Estate, LLC, to rezone approximately 0.50 acres located at 204 East South Park ST, from RMF to Central Business District (CBD) [as provided in Exhibit 5; Legal Description: CITY OF OKEECHOBEE beginning at the Northeast (NE) corner of Lot 2, Block 171, TOWN OF OKEECHOBEE, PB 5, PG 5, public records of Okeechobee County, FL, and run South along the East line of Lot 2, aforesaid a distance of 142.50-FT. Thence West parallel to South Park ST to the intersection of the West line of Lot 3, Block 171 extended South; thence North along said extended West line a distance of 142.50-FT to the South boundary of South Park ST; thence East along the South boundary of South Park ST to the POB. Said lands also described as follows: Lots 2 and 3, Block 171, TOWN OF OKEECHOBEE, PB 5, PG 5, public records of Okeechobee County, FL, also that part of North Curve ST and part of the former but now abandoned FL East Coast Railroad ROW as shown on Plat of FIRST ADDITION TO TOWN OF OKEECHOBEE, recorded in PB 3, PG 26, public records of St. Lucie County, FL, lying South of and adjacent to said Lots 2 and 3, together with Lot 4, Block 171, TOWN OF OKEECHOBEE, PB 5, PG 5, public records of Okeechobee County, FL. Also that part of North Curve ST as shown on Plat of FIRST ADDITION TO TOWN OF OKEECHOBEE, recorded in PB 3, PG 26, public records of St. Lucie County, FL, lying South of and adjacent to said Lot 4, and lying North of the following described line: commence at the NE corner of Lot 2 of said Block 171; thence South 00°01'50" West, a distance of 142.50-FT; thence South 90°00'00" West, a distance of 100.00-FT to the Southerly extension of the East line of said Lot 4 and the POB; thence continue South 90°00'00" West, a distance of 34.64-FT to the Point of Terminus1.

ITEM D. OF NEW BUSINESS CONTINUED: **VOTE: Ayes-Mayor Watford, Council Members Abney, Clark, Jarriel, and Keefe. Nays-none. Motion Carried.**

Attorney Fumero read proposed Ordinance No. 1214 by title only as follows: "AN ORDINANCE OF THE CITY OF OKEECHOBEE, FL; AMENDING THE OFFICIAL ZONING MAP OF THE CITY OF OKEECHOBEE BY REZONING A CERTAIN TRACT OF LAND MORE PARTICULARLY DESCRIBED HEREIN, FROM RMF TO CBD (PETITION NO. 20-002-R); AMENDING THE ZONING MAP ACCORDINGLY; PROVIDING FOR CONFLICT; PROVIDING FOR SEVERABILITY; AND PROVIDING FOR AN EFFECTIVE DATE."

Council Member Keefe moved to approve the first reading, and set a Final Public Hearing date of July 7, 2020, for proposed Ordinance No. 1214; seconded by Council Member Jarriel.

Planner Smith explained the Applicant recently purchased an existing medical practice together with the property. When an existing commercial or industrial use property that is non-conforming is transferred or sold, it must come into conformance. The existing medical practice has been in operation at this location well over 30 years, prior to the adoption of the Land Development Regulations. The request has been reviewed based on the criteria the Code of Ordinances provides, and it has been found to be compatible and an appropriate place for the current medical practice. The Planning Board and Planning Staff are recommending approval. Mayor Watford opened the floor for public comments; there was none.

VOTE: Ayes-Mayor Watford, Council Members Abney, Clark, Jarriel, and Keefe. Nays-none. Motion Carried.

E. Attorney Fumero provided a brief overview of the Charter Review process [as provided in Exhibit 6], and confirmed that the Charter has not been fully revised since approximately 1965. He posed three threshold issues for the Council to consider: scope of charter review; the process; and the timetable.

The consensus of the Council was to begin the review process with a template model Charter; appoint a review committee by the citizen board application process requiring members be a resident or property owner within the City; advertise for approximately 60-days; public input throughout the process will be vital; the timetable will be one year.

Direction was given to the Attorney and Administrator to ensure discussing expectations for this committee and any additional requirements is placed on a light agenda in the near future. The City Clerk was tasked with providing notices, advertisements, and processing the citizen board applications for Council to make the appointments.

- **F.** Mayor Watford entertained the option to conduct one meeting in July and/or August for the summer meeting schedule. After a brief discussion it was determined that the meeting schedule would remain unchanged.
- G. ITEM ADDED TO AGENDA. Mayor Watford provided a brief update on the outcome of the meeting held on June 10, 2020, regarding the Fire Services Interlocal Agreement (ILA) with the County. Those in attendance were himself, Okeechobee Board of County Commission (BOCC) Chair Terry Burroughs, the City and County Attorneys, Administrator MontesDeOca, and County Administrator Robbie Chartier. Representatives of the Local 2918 Fire Union were not present at this meeting as the City and County Attorneys determined their participation would have violated the sunshine law. Council Member Abney requested a copy of that determination in writing. It was recommended that a Joint Workshop between the BOCC and City Council be held to present the progress by this group. The BOCC approved and set a Joint Workshop for June 25, 2020 at 6:30 P.M.² to be held in the BOCC chambers. The consensus of the Council was to accept the invitation.

VIII. COUNCIL COMMENTS

Council Member Abney voiced his concerns with the complaints he has received regarding the quality of the Zoom meeting videos. Administrator MontesDeOca replied Staff is currently working to resolve technical issues.

Council Member Jarriel expressed his satisfaction with how the Council supports City businesses.

Council Member Keefe stated, "I wanted to publicly commend our citizens, and local law enforcement for the recent peaceful demonstrations conducted here locally. While across the nation and the globe, there have been riots and stand-offs between citizens and law enforcement, here in Okeechobee we have a community that can peacefully stand for their beliefs and share in the current activism of our nation. I appreciate the community standing in solidarity. The black lives matter movement has spurred a sense of unity across the nation that extends beyond color, race, or religion. I look forward to it growing to a sense of all of humanity standing together as one. A day when race or ethnicity are not instigators of controversy, because there is a unified belief that we are all equal and members of only one race, the human race. And to promote a community sense of inclusivity, I want to highlight another community that has been mistreated, oppressed, and even attacked, the lesbian, gay, bisexual, transgender and queer or questioning (LGBTQ) community, and I am sad that we have not announced publicly yet that June is pride month. Many municipalities across the state and nation issue proclamations declaring June as pride month. This simple act speaks volumes to those in the community, as it shows that they are recognized, accepted, and included. June 2020 marks the 50th anniversary of annual LGBTQ pride traditions. The first pride march in New York City was held on June 28, 1970 on the one-year anniversary of the stonewall uprising. Society has come far since then, but as we can see with the current events, there is more work to be done to get to a place of complete acceptance and inclusion, of all races, all genders, and all sexualities."

Council Member Clark requested an update on the funding available to the City from the Coronavirus Aid, Relief, and Economic Security (CARES) Act. Administrator MontesDeOca explained the County is currently maneuvering through the details. Information will be distributed once received. She then requested the information on the City providing its own ambulance services be an item on the July 7, 2020, agenda to compare to the proposed information to be provided at the Joint Workshop.

IX.		genda, Mayor Watford adjourned the meeting at scheduled for July 7, 2020, at 6:00 P.M.
	ATTEST:	Dowling R. Watford, Jr., Mayor
	Lane Gamiotea, CMC, City Clerk	

Please take notice and be advised that when a person decides to appeal any decision made by the City Council with respect to any matter considered at this meeting, he/she may need to ensure that a verbatim record of the proceeding is made, which record includes the testimony and evidence upon which the appeal is to be based. City Clerk media are for the sole purpose of backup for official records of the Clerk.

¹ The video file became corrupted due to technical difficulties during the meeting, combined with software setting changes that discontinued the digital backup.

² The time of the Joint Workshop was changed to 6:00 P.M. by the BOCC.





To:

Marcos Montes De Oca

From:

David Allen

Date:

06/17/2020

Re:

Request for disposal of obsolete and surplus equipment

The Public Works Department is requesting permission to dispose of obsolete and surplus equipment that is no longer needed by the City. The items for disposal in this batch of equipment include various pieces of shop maintenance equipment that has become outdated, non-repairable. A 1970 Ford Water Truck (T-2), 1997 Ford F250 ¾ Ton pick-up truck, Back Rack (fits 2011 Chevrolet Silverado), Bard A/C Unit, HP Pavilon Slimline computer, Sharp Carousel Microwave.

Clerk's Office/Records Room Surplus Items

Computers, Speakers, Copier, Dual Cassette Recorder, 3 Filing Cabinets (Items disposed in Records Room unclaimed)

Finance Department

Computers, Monitors

General Services

Miscellaneous unused office supplies

The process for disposal for all listed items will be the same as used with previous Govdeals.com procedures.



T-2 1970 FORD WATER TRUCK



#304 1997 FORD F250 PICK-UP TRUCK



BACK RACK FOR CHEVY PICK-UP



BARD A/C UNIT

Fire Department

CITY OF OKEECHOBEE

FIRE DEPARTMENT

MEMORANDUM

TO: Mayor Dowling R. Watford Jr. and City Council: Wes Abney, Monica Clark, Bob

Jarriel and Bobby Keefe

FROM: Fire Chief Herb Smith

RE: Request to Purchase Opticom Preemption Kits

DATE: 6/26/2020

Please accept this letter with the attached documentation as a request for the City Council's approval to purchase the Opticom Preemption Kits for the Fire Department vehicles in the amount of \$21,280.00. This line item was budgeted for FY 2019-2020 Capital Improvements. Opticom is the company that is being jointly used between the county and city for the preemption program so it is considered a sole source (see attached sole source letter).



PURCHASE REQUISITION

CITY OF OKEECHOBEE 55 S.E. Third Avenue Okeechobee, FL 34974-2903

Tel: 863-763-3372 Fax: 863-763-1686

TO:

Transportation Control Systems 1030 South 86th Street Tampa, FL 33619 Req. No. <u>16709</u>

Important: This number must be shown on all invoices, packages, cases, tickets and correspondence.

SHIP TO:

City of Okeechobee 55 SE Third Avenue Okeechobee, FL 34974

INVOICE IN DUPLICATE:

THIS ORDER SUBJECT TO CONDITIONS ON FACE. NO CHANGES MAY BE MADE WITHOUT WRITTEN PERMISSION OF PROCUREMENT MANAGEMENT.

DATE	VENDOR NO.	DELIVERY DATESHIP VIA BEST WAY		F.O.B. DE	ST.	TERMS	
5/1/2020	<u> </u>	N/A		N/A	N/A	NET 30	
ITEM NO	ACCT. NUMBER	QUANTITY	UNIT	DESCRIPTION	UNIT		AMOUNT
	304-522-6400	7		Quote #9765 GPS Preemption Opticom Vehicle Kit (7 kits @ \$3,040.00 ea)	UNII		\$21,280.00
OLEV OF OREE				TOTAL		******************************	\$21,280.00

CITY OF OKEECHOBEE IS EXEMPT FROM FEDERAL EXCISE AND TRANSPORTATION TAXES AND STATE SALES TAX. DO NOT INCLUDE THESE TAXES IN YOUR INVOICE. EXEMPTION CERTIFICATE WILL BE SIGNED UPON REQUEST. STATE SALES TAX EXEMPTION NO. 85-8012621656C-6 FEDERAL I.D. NO 59-60000-393

		AUTHORIZED SIGNATURE
	RECEIVING RECORD	
	* SOLE SOURCE	
□ PAR	ΓIAL	□ FINAL



City of Okeechobee

Fire Department



5 May 2020

Marcos City Administrator

Re: Sole Source

As you are aware, we have been in discussions with the county and a third party (provides equipment/services)(Opticom) regarding the preemption program. Please accept this document as an approval request for the purchase of the required equipment for the vehicles. This was included in our current budget. Opticom was the company that was being jointly used between the county and city.

Respectfully,

Herby Smith

Fire Chief/Marshal

	AGENDA	SEPTEMBER 24, 2019 - REGULAR MEETING & FINAL BUDGET PUBLIC HEARING - PAGE 4 OF 10 COUNCIL ACTION - DISCUSSION - VOTE
χ. A O	PUBLIC HEARING CONTINUED C.2.a) Molion to adopt proposed Ordinance No. 1191.	
	b) Public comments and discussion.	Mayor Watford asked whether there were any questions or comments from the public; there were none. There was no discussion from the Council.
~~~	c) Vote on motion.	VOTE:
		WATFORD – YEA ABNEY – YEA JARK – YEA MOTION CARRIED.
	D.1.a) Motion to read proposed Ordinance No. 1192 by title only, setting the annual budget for proposed Fiscal Year October 1, 2019, through September 30, 2020 (Exhibit 2).	Council Member Jarriel moved to read proposed Ordinance No. 1192 by litle only, setting the annual budget for October 1, 2019, through September 30, 2020; seconded by Council Member Clark.
	b) Vote on motion to read by title only.	VOTE:
		Watford Yea Abney – Yea Clark – Yea Jarriel – Yea Motion Carried.
	c) City Attorney to read proposed Ordinance No. 1192 by title only.	Attorney Cook read proposed Ordinance No. 1192 by title only as follows: "AN ORDINANCE ADOPTING AN ANNUAL BUDGET FOR THE CITY OF OKEECHOBEE, FLORIDA; FOR THE FISCAL YEAR BEGINNING OCTOBER 1, 2019, AND ENDING SEPTEMBER 30, 2020; WHICH BUDGET SETS FORTH GENERAL FUND REVENUES OF \$1,327,485.00, TRANSFERS-IN OF \$1,583,181.00, AND EXPENDITURES OF \$4,342,501.00; PUBLIC FACILITIES IMPROVEMENT FUND REVENUES OF \$2,283,619.00, EXPENDITURES OF \$1,047,988.00, AND TRANSFERS-OUT OF \$350,000.00, LEAVING A FUND BALANCE OF \$885,631.00; CAPITAL IMPROVEMENT PROJECTS FUND REVENUES OF \$4,273,470.00, EXPENDITURES OF \$780,940.00, AND TRANSFERS-OUT OF \$1,233,181.00, LEAVING A FUND BALANCE OF \$2,283,393.00; OTHER GRANTS FUND REVENUES OF \$37,490.00; AND EXPENDITURES OF \$20,000.00, LEAVING A FUND BALANCE OF \$20,000.00, LEAVING A FUND BALANCE OF \$20,000.00, LEAVING A FUND BALANCE OF \$2,000.00, LEAVING A FUND BALANCE OF \$2,000.00, AND EXPENDITURES OF \$5,000.00, LEAVING A FUND BALANCE OF \$2,000.00, AND EXPENDITURES OF \$5,000.00, LEAVING A FUND BALANCE OF \$4,200.00, PROVIDING FOR CONFLICT; PROVIDING FOR SEVERABILITY, AND PROVIDING FOR AN EFFECTIVE DATE."
	2.a) Motion to adopt proposed Ordinance No. 1192.	Council Member Jarriel moved to adopt proposed Ordinance No. 1192; seconded by Council Member Clark.
	b) Public comments and discussion.	The General Fund Budget Summary lists the beginning Fund Balance of \$4,342,501.00; Estimated Revenues of \$5,884,984.00 (\$2,222,209.00 Ad Valorem, \$3,762,775.00 Other Fees, Intergovernmental, Charges for Services, Fines/Forfeitures/Penalties, Uses of Money and Property, and Other Revenues; \$350,000.00 Transferred-In from Public Facilities Improvement Fund; \$1,233,181.00 Transferred-In from Capital Improvement Projects Fund). Total Projected Expenditures of \$7,568,165.00; leaving a Fund Balance of \$4,342,501.00.

	September 24,	SEPTEMBER 24, 2019 - REGULAR METING & FINAL BUDGET PUBLIC HEARING - PAGE 5 OF 10	SLIC HEARING - PAGE 5 OF 10
	COUN	COUNCIL ACTION - DISCUSSION - VOTE	
VI. PUBLIC HEARING CONTINUED D.2.b) Public comments and discussion continued.	Public Facility Improvement (Transportation 301) Fund: Beginning Revenue Estimates of \$1,262,512.00; Total Expenditures Projected of Transferred-Out to General Fund; leaving a Fund Balance of \$885,631.00.	Public Facility Improvement (Transportation 301) Fund: Beginning Fund Balance of \$1,021,107.00; Total Revenue Estimates of \$1,262,512.00; Total Expenditures Projected of \$1,047,988.00, plus \$350,000.00 to be Transferred-Out to General Fund; leaving a Fund Balance of \$885,631.00.	e of \$1,021,107.00; Total 3, plus \$350,000.00 to be
	Capital Improvements Projects (304) Fur of \$225,000.00, Total Projected Expenditur leaving a Fund Balance \$2,249,349.00.	Capital Improvements Projects (304) Fund: Beginning Fund Balance is \$4,048,470.00; Total Revenues Estimates of \$225,000.00; Total Projected Expenditures are \$790,940.00, plus \$1,233,181.00 transferred-out to General Fund; leaving a Fund Balance \$2,249,349.00.	; Total Revenues Estimates ferred-out to General Fund;
	Appropriations Grant (307) Funds: Be \$209,000.00; Total Projected Expenditures	Appropriations Grant (307) Funds: Beginning Fund Balance of \$0.00; Appropriation Funds Revenue of \$209,000.00; Total Projected Expenditures of \$210,000.00; teaving a Fund Balance of (\$1,000.00).	ation Funds Revenue of 1,000.00).
	Law Enforcement Special (601) Fund: I \$1,000.00; Total Projected Expenditures as	Law Enforcement Special (601) Fund: Beginning Fund Balance is \$9,920.00; Total Estimated Revenues of \$1,000.00; Total Projected Expenditures as \$6,500.00; leaving a Fund Balance of \$4,420.00.	Estimated Revenues of .00.
	Mayor Watford opened the floor for public comments and quest from the Council. Personnel changes approved by adopting the position to Account Supervisor including a salary increase; the positions, one within the City Clerk's Office (in place of a pa Services; a \$2,000.00 base salary increase for the General Servichianged to a full-time position including a salary increase; an positions to be hired through Labor Finders as a contract service.	Mayor Watford opened the floor for public comments and questions; there were none. There was no discussion from the Council. Personnel changes approved by adopting the budget include: a promotion for the Account Clerk position to Account Supervisor including a salary increase; the addition of two full-time Administrative Secretary positions, one within the City Clerk's Office (in place of a part-time Office Assistant) and one within General Services; a \$2,000.00 base salary increase for the General Services Coordinator position; the Code Officer position changed to a full-time position including a salary increase; and providing for Public Works seasonal part-time positions to be hired through Labor Finders as a contract service.	There was no discussion otion for the Account Clerk e Administrative Secretary and one within General r; the Code Officer position Works seasonal part-time
c) Vote on motion.		VOTE:	
	Watford – Yea Jarriel – Yea	Abney – Yea Keefe – Yea	CLARK – YEA Motion Carried.
E.1.a) Motion to read proposed Ordinance No. 1193 by title only for Comprehensive Plan Future Land Use Map Amendment, Application No. 19-001-SSA, reclassifying Lots 10 to 12 of Block 178, OKEECHOBEE, from Single Family to Multi-Family (Exhibit 3).		Council Member Keefe moved to read proposed Ordinance No. 1193 by Itille only, amending the Comprehensive Plan Future Land Use Map (FLUM) as submitted by Application No. 19-001-SSA, [Mr. Helio J. Pereda as registered agent of the property owner 110 Marion Road, Inc.], reclassifying Lots 10, 11, and 12, of Block 178, OKEECHOBEE [Plat Book 5, Page 5, Okeechobee County Public Records], from Single Family Residential (SF) to Multi-Family Residential (MF); seconded by Council Member Jarriel.	anding the Comprehensive lilo J. Pereda as registered Block 178, OKEECHOBEE lential (SF) to Multi-Family
b) Vote on motion to read by title only.		VOTE:	
	Watford – Yea Jarnel – Yea	Abney – Yea Keefe – Yea	CLARK – YEA Motion Carried.

ORDINANCE NO. 1211

AN ORDINANCE OF THE CITY OF OKEECHOBEE, FLORIDA; AMENDING SECTION 6-1 OF CHAPTER 6 OF THE CODE OF ORDINANCES TO PROVIDE FOR THE SALE OF ALCOHOL INCLUDING PACKAGE SALES WITHIN THE CITY AT CERTAIN TIMES EVERY DAY; PROVIDING FOR CONFLICT; PROVIDING FOR SEVERABILITY; PROVIDING FOR AN EFFECTIVE DATE.

- WHEREAS, the City of Okeechobee, Florida, has a legitimate interest to govern the sales of alcoholic beverages within the City; and
- WHEREAS, the City has historically prohibited retail package sales of alcohol on Sundays; and
- WHEREAS, the Okeechobee Board of County Commissioners recently amended its ordinance to allow alcohol sales excluding package sales beginning at 10:00 a.m. on Sunday; and
- **WHEREAS**, it is appropriate to fashion an ordinance that prohibits the sale of alcohol at the same prescribed times every day of the week.
- NOW THEREFORE, be it ordained by the City Council of the City of Okeechobee, Florida; presented at a duly advertised public meeting; passed by majority vote of the City Council; and properly executed by the Mayor or designee, as Chief Presiding Officer for the City:
- **SECTION 1:** That Chapter 6, Alcoholic Beverages, Code of Ordinances for the City of Okeechobee Florida, is hereby amended to the following extent:
 - Sec. 6-1. Hours: Sunday sales: holiday sales.
 - (a) Hours for sale of all alcoholic beverages. Except as otherwise provided in this section, it shall be unlawful for any person or entity holding an alcoholic beverage license issued by the State of Florida to serve or sell, or cause to be sold or consumed, or to permit the sale or consumption of any alcoholic beverage between the hours of 2:00 a.m. and 7:00 a.m. daily, Monday through Saturday.
 - (b) Sale of alcohol limited on Sunday. Except as otherwise provided in this section, it shall be unlawful for any person or entity holding an alcoholic beverage license issued by the State of Florida to serve, sell, or permit to be served or sold or consumed in or on their premises, all alcoholic beverages between the hours of 2:00 a.m. Sunday, and 1:00 p.m. Sunday. All alcoholic beverages may be sold, served, or consumed on Sundays from 1:00 p.m. to midnight, excluding package sales of liquors.
 - (e) (b) Authority of police department. The chief of police, or his officers, may enter upon and into any establishment holding an alcoholic beverage license issued by the State of Florida for inspection purposes, or other such purpose as permitted by general law, during such business hours, or at such time as the license holder, his agent or employee, or such other persons who may be within the premises, to determine compliance with this section. If it reasonably appears to the officer that alcohol is being served, consumed or sold, past the time permitted in this section, the chief of police, or his officers, are authorized to immediately order the establishment to be closed. This failure to comply with this section may also subject the license holder, the owner of the business, or a tenant leasing from a license holder to any additional penalties as may be imposed by F.S. ch. 162, or this Code.
 - (d) (c) Permit suspension.
- **SECTION 2: CONFLICT.** That all Ordinances or parts of Ordinances in conflict herewith are hereby repealed.
- SECTION 3: SEVERABILITY. That if any clause, section or other part of this Ordinance shall be held invalid or unconstitutional by any court of competent jurisdiction, the remainder of this Ordinance shall not be affected thereby, but shall remain in full force and effect.

SECTION 4: EFFECTIVE DATE . This Ordinand passage.	e shall take effect immediately upon its
INTRODUCED for the First Reading and set for Fi 2020.	nal Public Hearing on this <u>2nd</u> day of <u>June</u> ,
ATTEST:	Dowling R. Watford, Jr., Mayor
Lane Gamiotea, CMC, City Clerk	
PASSED AND ADOPTED after Second and Final	Public Hearing this <u>7th</u> day of <u>July, <u>2020</u>.</u>
	Dowling R. Watford, Jr., Mayor
ATTEST:	
Lane Gamiotea, CMC, City Clerk	
REVIEWED FOR LEGAL SUFFICIENCY:	
John J. Fumero, City Attorney	

ORDINANCE NO. 1213

AN ORDINANCE OF THE CITY OF OKEECHOBEE, FLORIDA; AMENDING THE OFFICIAL ZONING MAP OF THE CITY OF OKEECHOBEE BY REZONING CERTAIN TRACTS OF LAND MORE PARTICULARLY DESCRIBED HEREIN, FROM RESIDENTIAL MULTIPLE-FAMILY TO INDUSTRIAL ZONING DISTRICT (PETITION NO. 20-001-R); AMENDING THE ZONING MAP ACCORDINGLY; PROVIDING FOR CONFLICT; PROVIDING FOR SEVERABILITY; AND PROVIDING FOR AN EFFECTIVE DATE.

- **WHEREAS**, the City Council for the City of Okeechobee, Florida has adopted Ordinance No. 402 in which a revised Official Zoning Map was adopted for said City; and
- WHEREAS, Loumax Development Inc., on behalf of the property owner Nemec Children's Trust, has heretofore filed Petition No. 20-001-R, pursuant to the Land Development Regulations of the City of Okeechobee for the purpose of rezoning certain tracts of land consisting of approximately 2.87 acres from Residential Multiple-Family to Industrial; and
- WHEREAS, said Petition was reviewed by the City's Planning Consultant who determined, based on initial findings and review provided by the Applicant, that such Petition is inconsistent with the Comprehensive Plan; and
- WHEREAS, said Petition being reviewed by the City's Planning Board at a duly advertised Public Hearing initially held on February 20, 2020, and at the request of the Applicant, deferred to March 19, 2020, deferred to April 16, 2020, and deferred to May 21, 2020, determined that such Petition is inconsistent with the Comprehensive Plan; and
- **WHEREAS**, the City Council disagreed with the recommendation of the Planning Board and hereby finds such Petition No. 20-001-R to be consistent with the City's Comprehensive Plan and deems it in the best interest of the inhabitants of said City to amend aforesaid revised Zoning Map as hereinafter set forth.
- **NOW, THEREFORE,** be it ordained before the City Council of the City of Okeechobee, Florida; presented at a duly advertised public meeting; and passed by majority vote of the City Council; and properly executed by the Mayor or designee, as Chief Presiding Officer for the City; that:

SECTION 1: LEGAL DESCRIPTION.

The following described land consisting of approximately 2.87 acres, as the subject property, located in the City of Okeechobee, to-wit:

ALL OF BLOCKS 190 AND 191, OKEECHOBEE, PLAT BOOK 5, PAGE 5 PUBLIC RECORDS OF OKEECHOBEE COUNTY, FLORIDA; together with

A PORTION OF THE FLORIDA EAST COAST RAILWAY COMPANY RIGHT-OF-WAY, SINCE ABANDONED, AND OF NORTH CURVE STREET, SINCE ABANDONED, AS SHOWN ON PLAT OF FIRST ADDITION TO OKEECHOBEE, FLORIDA, AS RECORDED IN PLAT BOOK 5, PAGE 6, OF THE PUBLIC RECORDS OF OKEECHOBEE COUNTY, FLORIDA, AND BEING MORE PARTICULARLY DESCRIBED AS FOLLOWS: COMMENCE AT THE INTERSECTION OF THE NORTH RIGHT-OF-WAY LINE OF SOUTHWEST 6TH STREET WITH THE WEST RIGHT-OF-WAY OF SOUTHWEST 7TH AVENUE; THENCE NORTH 00°08'53" WEST ALONG THE WEST RIGHT-OF-WAY LINE OF SAID SOUTHWEST 7TH AVENUE, A DISTANCE OF 76.17 FEET TO THE POINT OF BEGINNING; THENCE SOUTH 89°49'42" WEST, A DISTANCE OF 199.99 FEET TO THE INTERSECTION WITH THE NORTHERLY EXTENSION OF THE WEST LINE OF BLOCK 251 OF SAID PLAT OF FIRST ADDITION TO OKEECHOBEE; THENCE NORTH 00°08'48" WEST ALONG SAID NORTHERLY EXTENSION, A DISTANCE OF 693.57 FEET TO THE INTERSECTION WITH THE WESTERLY EXTENSION OF THE NORTH RIGHT-OF-WAY LINE OF SOUTHWEST 4TH STREET; THENCE NORTH 89°47'29" EAST ALONG SAID WESTERLY EXTENSION, A DISTANCE OF 60.00 FEET TO THE NORTHWEST CORNER OF SOUTHWEST 4TH STREET; THENCE SOUTH 00°08'48" EAST ALONG THE WEST RIGHT-OF-WAY LINE OF SOUTHWEST 4TH STREET, A DISTANCE OF 100.00 FEET TO THE NORTHWEST CORNER OF LOT 1, BLOCK 190, OKEECHOBEE, ACCORDING TO THE PLAT THEREOF AS RECORDED IN PLAT BOOK 5, PAGE 5, OF THE PUBLIC RECORDS OF OKEECHOBEE

COUNTY, FLORIDA, SAID POINT BEING A POINT OF CURVATURE OF A CURVE TO THE LEFT AND HAVING FOR ITS ELEMENTS, A CENTRAL ANGLE OF 27°36'08 AND A RADIUS OF 1230.00 FEET; THENCE SOUTHEASTERLY ALONG SAID CURVE, AN ARC DISTANCE OF 592.55 FEET TO THE SOUTHEAST CORNER OF BLOCK 191 OF SAID PLAT OF OKEECHOBEE; THENCE SOUTH 00°08'53" EAST ALONG THE WEST RIGHT-OF-WAY LINE OF SAID SOUTHWEST 7TH AVENUE, A DISTANCE OF 23.65 FEET TO THE POINT OF BEGINNING.

SECTION 2: ZONING MAP AMENDMENT.

That the aforesaid Revised Zoning Map of the City of Okeechobee be amended to reflect the subject property to be changed from Residential Multiple-Family to Industrial.

SECTION 3: CONFLICT.

All ordinances or parts of ordinances in conflict herewith are hereby repealed.

SECTION 4: SEVERABILITY.

If any provision or portion of this Ordinance is declared by any court of competent jurisdiction to be void, unconstitutional, or unenforceable, then all remaining provisions and portions of this ordinance shall remain in full force and effect.

SECTION 5: EFFECTIVE DATE.

This Ordinance shall become effective thirty-one (31) days after its adoption if the associated Comprehensive Plan Amendment (20-002-SSA) is adopted and not timely challenged. If the Comprehensive Plan is timely challenged, this ordinance shall become effective on the date the State Land Planning Agency or the Administration Commission enters a final order determining the Comprehensive Plan Amendment to be in compliance.

INTRODUCED for First Reading and set for F 2020.	inal Public Hearing on this <u>16th</u> day of <u>June</u> ,
ATTEST:	Dowling R. Watford, Jr., Mayor
ATTEOL	
Lane Gamiotea, CMC, City Clerk	
PASSED AND ADOPTED after Second and Fire	nal Public Hearing this <u>7th</u> day of <u>July, <u>2020</u>.</u>
ATTEST:	Dowling R. Watford, Jr., Mayor
Lane Gamiotea, CMC, City Clerk	
REVIEWED FOR LEGAL SUFFICIENCY:	
John J. Fumero, City Attorney	

	y of Okeechobee	Date: -	6-20	Petition No.	20-001-K
General Services Department		Fee Paid:		Jurisdiction:	PB+CC,
	S.E. 3 rd Avenue, Room 101 eechobee, Florida 34974-2903	1 st Hearing:	2-20-20	2 nd Hearing:	3-17-20/
	one: (863) 763-3372, ext. 9820	Publication D	ates:		/
	:: (863) 763-1686	Notices Maile	ed: 2-5-20		
	Ruth G. Spradley & Bale Bile	one, Special	Exception and '	Variance ON	
1	Name of property owner(s): 1/NEM				. 71.1
2	Owner mailing address: ¥5243 EU	JROPA DRIVE	E, UNIT P , BOY	NTON BEACH,	FL 33437
3	Name of applicant(s) if other than	owner: NEAL	MARKUS		
4	Applicant mailing address: P.O. BOX 5501, FT. LAUDERDALE, FL 33310				
	E-mail address: NJMARKUS@GMAIL.COM				
5	Name of contact person (state rela	ationship): STI	EVEN L DOBB	S - CONSULTA	ANT
6	Contact person daytime phone(s):	863-824-7644	1		
		PROPERT	Y INFORMATIO	N	
7	Property address/directions to property ROAD 70 WEST, TURN SOUTH APPROXIMATELY 1,400 FT TO	ONTO SW 71			E STATE
	Describe current use of property:				
8	VACANT				
	0.00				
	Describe improvements on propert	ty (number/typ	e buildings, dwel	ling units, occu	pied or vacant, etc.
0	VACANT				
9	VACANT				
	Source of potable water: OUA		od of sewage dis		
10	Approx. acreage: 2.87 ✓		in a platted subd		
	Is there a use on the property that	is or was in vio	plation of a city o	r county ordinan	ice? If so, describe:
11	NO				
12	Is a pending sale of the property su			granted? YES	
	Describe uses on adjoining proper North: INDUSTRIAL	ty to the North		LE FAMILY	
13	South: CHILD-CARE MULTI- FO	mily	West: VACA	NT	0-
11	Existing zoning: MULTI FAMILY RE				SF PESIDENTIAL & MULTI
14	0.005				
15	Have there been any prior rezoning property? (X)No ()Yes. If y	g, special exce	eption, variance, o	or site plan appr	FAMILY RESIDENTIAL ovals on the
	property: (_X_/NO (/Tes. II)	yes provide da	no, ponnon numb	or and nature 0	approval.
16	Request is for: (X) Rezone () Special E	xception ()	Variance	
17	Parcel Identification Number: 3-15-	-37-35-0010-0	1910-0010, 3-21	-37-35-0020-02	2510-0130

3-15-37-35-0010-01900-0010 🗸

	REQUIRED ATTACHMENTS
18	Applicant's statement of interest in property: CONTRACT PURCHASER
19	Non-refundable application fee: Rezoning: \$850 plus \$30/acre; Special Exception: \$500 plus \$30/acre; Variance: \$500 Note: Resolution No. 98-11 Schedule of Land Development Regulation Fees and Charges B When the cost for advertising publishing and mailing notices of public hearings exceeds the established fee, or when a professional consultant is hired to advise the city on the application, the applicant shall pay the actual costs.
20	Last recorded warranty deed: 08/01/1990
21	Notarized letter of consent from property owner (if applicant is different from property owner)
22	Three property surveys (one no larger than 11x17) containing: a. Certified boundary survey, date of survey, surveyor's name, address and phone number b. Legal description of property pertaining to the application
	c. Computation of total acreage to nearest tenth of an acre
23	List of surrounding property owners with addresses and location sketch of the subject property. See the Information Request Form from the Okeechobee Property Appraiser's Office (attached)
24	Affidavit attesting to completeness and correctness of the list (attached)
25	Completed specific application and checklist sheet for each request checked in line 15
	19 20 21 22 23 24

Confirmation of Information Accuracy

I hereby certify that the information in this application is correct. The information included in this application is for use by the City of Okeechobee in processing my request. False or misleading information may be punishable by a fine of up to \$500.00 and imprisonment of up to 30 days and may result in the denial of this application.

Signature	Printed Name NEAL MARKUS	Date /2/19/19.
		- / / / /

For questions relating to this application packet, call General Services Dept. at (863)-763-3372, Ext. 9820

Loumax Development, Inc.

(Description of requested land use change and reason for request)

Loumax Development, Inc. has a contract to purchase approximately 2.87 acres located in Sections 15 and 21, Township 37S, and Range 35E. The property's parcel IDs are 3-15-37-35-0010-01910-0010, 3-21-37-35-0020-02510-0130, 3-15-37-35-0010-01900-0010. It is currently located in the City of Okeechobee with a current zoning of Residential Multiple Family.

The primary intent of rezoning this parcel is to change the zoning to Industrial. The proposed zoning is consistent with adjacent lands at this location surrounded by industrial, single family, churches, and other multifamily lands.

This application is for the City to grant a zoning on this parcel from the existing Residential Multiple Family to Industrial. There is adequate access to the property from SW 7th Avenue.

Loumax Development, Inc. requests that the Planning Board recommend to the City Council to grant the request to zone this parcel of land to Industrial.

- F-1	ADDITIONAL INFORMATION REQUIRED FOR A REZONING
A	Current zoning classification: RES. MULTI FAM Requested zoning classification: INDUSTRIAL
В	Describe the desired permitted use and intended nature of activities and development of the property? EXPAND EXISTING INDUSTRIAL FACILITY TO THE NORTH
C	Is a Special Exception necessary for your intended use? (X) No (Yes If yes, briefly describe:
D	Is a Variance necessary for your intended use? (X) No () Yes If yes, briefly describe:
E	Attach a Traffic Impact Study prepared by a professional transportation planner or transportation engineer, if the rezoning or proposed use will generate 100 or more peak hour vehicle trip ends using the trip generation factors for the most similar use as contained in the Institute of Transportation Engineers most recent edition of Trip Generation. The TIA must identify the number of net new external trips, pass-bay calculations, internal capture calculations, a.m. and p.m. peak hour trips and level of service on all adjacent roadway links with and without the project.
F	Responses addressing the required findings for granting a rezoning or change in Land Development Regulations as described below. Attach additional sheets as necessary.
	FINDINGS REQUIRED FOR GRANTING A REZONING OR CHANGE IN LAND DEVELOPMENT REGULATIONS (Sec. 70-340, LDR page CD70:16)
the	s the Applicant's responsibility to convince the Planning Board/LPA and City Council that approval of proposed rezoning is justified. Specifically, the Applicant should provide in his/her application and esentation sufficient explanation and documentation to convince the reviewing bodies to find that:
1.	The proposed rezoning is not contrary to Comprehensive Plan requirements.
2.	The proposed use being applied for is specifically authorized under the zoning district in the Land Development Regulations.
3.	The proposed use will not have an adverse effect on the public interest.
4.	The proposed use is appropriate for the location proposed, is reasonably compatible with adjacent land uses, and is not contrary or detrimental to urbanizing land use patterns.

5. The proposed use will not adversely affect property values or living conditions, or be a deterrent to the improvement or development of adjacent property.

Findings required for rezoning or change in land development regulations (cont.)

6.	The proposed use can be suitably buffered from surrounding uses, so as to reduce the impact of any nuisance or hazard to the neighborhood
7.	The proposed use will not create a density pattern that would overburden public facilities such as schools, streets, and utility services
8.	The proposed use will not create traffic congestion, flooding or drainage problems, or otherwise affect public safety.
9.	The proposed use has not been inordinately burdened by unnecessary restrictions.
The ligh	e City staff will, in the Staff Report, address the request and evaluate it and the Applicant's submission in It of the above criteria and offer a recommendation for approval or denial.

(Rev 9/2017) Page 7 of 11

Loumax Development, Inc.

Responses to Standards for Considering Changes in Zoning

1. The proposed change is not contrary to the Comprehensive Plan Requirements;

The proposed request in not contrary to the Comprehensive plan requirements and is currently zoned Residential Multiple Family and the surrounding properties are zoned industrial, single family and multi-family.

2. The proposed use being applied for is specifically authorized under the zoning district in the Land Development Regulations;

The proposed of expanding Industrial projects on Industrially zoned land is specifically authorized under the proposed zoning district in the Land Development Regulations.

3. The proposed use will not have an adverse effect on the public interest;

The proposed land use change should have a positive impact on the public interest to develop land that has access to all utilities and roads and bring the land value up as a developed parcel instead of undeveloped.

4. The proposed use is appropriate for the location proposed, is reasonably compatible with adjacent land uses and is not contrary or detrimental to urbanizing land use patters;

The proposed use is appropriate for the location and compatible with the adjacent land uses.

5. The proposed use will not adversely affect property values or living conditions, or be a detriment to the improvement or development of adjacent property;

The proposed use should positively impact property values, living conditions and be an improvement to the adjacent property and develop previously undeveloped land.

6. The proposed use can be suitably buffered from surrounding uses, so as to reduce the impact of any nuisance or hazard to the neighborhood;

The proposed use can be suitably buffered from surrounding unlike uses to the south and west. The parcel is bounded to the east by SW 7th Avenue. To the north is the applicant's Industrial Property

7. The proposed use will not create a density pattern that would overburden public facilities such as schools, streets, and utility services;

The use will not create density patterns that would overburden any public facilities. The potential development impacts will be within the already available amenities.

8. The proposed use will create traffic congestion, flooding, or drainage problems, or otherwise affect public safety;

The proposed use will not impact traffic congestion as this is already a heavily traveled street with adequate capacity for the additional traffic. To the east, there is a major ditch to the east where the parcel will drain into SW 7th Avenue ditch, a major collector in the City that discharges directly into the Rim Canal adjacent to Lake Okeechobee. This project will not adversely affect public safety.

9. The proposed use has not been inordinately burdened by unnecessary restrictions:

The proposed use has not been inordinately burdened by unnecessary restrictions.

Between

FILED FOR REGORD OKEECHOEEE CO. FL.

90 AUG 31 PM 2: 01

GLORIA J. FORD CLERK OF CIRCUIT COURT

₩ 4053 1700

ETU

Warrantu

day of August

This Instrument prepared by:

2001 Palm Beach Lakes Blvd., #400 West Palm Beach, Florida 33409

JAMES NEMEC, ESQUIRE

19 90

222090

grantor."

. grantee*.

0 0, 5 5

having an address at County of Palm Beach, State of Florida,

JAMES NEMEC and RUTH B. NEMEC, his wife

and RUTH GENEVIEVE SPRADLEY and GALE BARTLETT NEMEC, as Trustees

whose post office address is 7530 Clarke Road, Lake Clarke Shores, Fl.

and other good and valuable considerations, receipt whereof by grantor is hereby acknowledged, has granted bargained and sold to grantee, and grantee's heirs, legal representatives, successors and assigns forever, the following described land, situate, lying and being in Okeechobee County, Florida: All of Block 191, TOWN OF OKEECHOBEE, according to the plat thereof recorded in Plat Book 2, Page 17, St. Lucie County, Florida, public records, lying in Okeechobee County.

That portion of the Florida East Coast Railway Company Right-of-way, since abandoned, and of North Curve Street, since abandoned, as shown on Plat of First Addition to Okeechobee, Florida, as recorded in Plat Book 2, page 26, of the Public Records of Saint Lucie County, Florida, and in Plat Book 1, page 11, of the Public Records of Ckeechobee County, Florida, which is bounded on the West by the Northerly extension of the West Line of Block 251 (same also being a part of the East line of a tract of land known as the STATION GROUNDS of said Railway Company), and on the South by a line extending from the Southernmost point of Block 191, as shown on the Plat of the Town of Okeechobee, as recorded in Plat Book 2, page 17, of the Public Records of St. Lucie County, Florida, and in Plat Book 1, page 10, of the Public Records of Okeechobee County, Florida, in a Westerly direction, said line being North of and parallel with the Westerly extention of the North line of Third Street, and which is bounded on the North by the Westerly extension of the North line of Fifth Street, of said Town of Okeechobee aforesaid and all that part of Fourth Street and Fifth Street lying West of Seventh Avenue in said town of Okeechobee. Lots 1 to 6, inclusive of Block 190, OKEECHOBEE, according to the plat thereof re-recorded in Plat Book 2, page 17 of the public records of St. Lucie County,

TORP LIPP with all tenements, hereditaments and appurtenances thereto belonging or in anywise

To Mave and to Gold, the same in fee simple forever.

 $ilde{m{\mathcal{A}}}$ ${m{\Pi}}{m{\Pi}}$ the grantor hereby covenants with said grantee that grantor is lawfully seized of said land in fee simple; that grantor has good right and lawful authority to sell and convey said land; that grantor hereby fully warrants the title to said land and will defend the same against the lawful claims of all persons whomsoever; and that, except as above noted, said land is free from all encumbrances.
*"Grantor" and "grantee" are used for singular or plural, as context requires.

in initness initereof, grantor has hereunto set grantor's hand and seal the day and year first above written.

Signed sealed and delivered in our presence:

eun

Pearson

STATE OF FLORIDA

COUNTY OF PALM BEACH

The foregoing instrument was acknowledged before me this 24 day of August

1990

JAMES NEMEC and RUTH B. NEMEC, his wife.

My commission expires: NOTARY PUBLIC STATE OF FLORIDA-MY COMMISSION EXP JUNE 22,1993 BONDED THRU GENERAL INS. UND.

334 చ Beach

City of Okeechobee 55 SE 3rd Avenue Okeechobee, FL 34974

Tele: 863-763-3372 Fax: 863-763-1686

LAND USE POWER OF ATTORNEY

		The suppose that the contract the suppose is the suppose of the suppose to the suppose the suppose to the suppose the suppose to the suppose the suppo					
Name of Property Owner(s): NEMEC CHILDRENS TRUST							
Mailing Address: 6	08 HARBOUR POINT WAY, GREENA	CRES, FL 33413					
			ACCOMPANIE FARMED APPROXIMENT OF THE PROPERTY				
Home Telephone:	Work:	Cell:	863-634-4497				
Property Address:	500-600 BLOCK OF SW 7TH AVEN	UE					
Parcel ID Number:	3-15-37-35-0010-01910-0010, 3-21-3	37-35-0020-02510-0130, 3-15-	37-35-0010-01900-0010				
Name of Applicant:	LOUMAX DEVELOPMENT INC						
Home Telephone:	Work:	Cell:	954-347-1077				
The undersigned, being the record title owner(s) of the real property described above, do hereby grant unto the applicant stated above the full right and power of attorney to make application to the City of Okeechobee to change the land use of said property. This land use change may include rezoning of the property, the granting of special exception or variances, and appeals of decisions of the Planning Department. It is understood that conditions, limitations and restrictions may be place upon the use or operation of the property. Misstatements upon application or in any hearing may result in the termination of any special exception or variance and a proceeding to rezone the property to the original classification. This power of attorney may be terminated only by a written and notarized statement of such termination effective upon receipt by the Planning Department.							
effective upon receipt by the Planning Department. IN WITNESS WHEREOF THE UNDERSIGNED HAVE SET THEIR HAND AND SEALS THIS DAY OF December 20 Mg OWNER OWNER OWNER WITNESS WITNESS							
acknowledged before n	ned authority personally appeared ne that they are the owner(s) of the	e real property described a	above and that they executed the				
Notary Public:	A CONTRACTOR OF THE PROPERTY O	and subscribed this TEMPLENE N Commission # Expires Septon Bonded Thru Budget	GG 102811 hber 9, 2021				
Commission Expires: _	09/09/21						



Department of State / Division of Corporations / Search Records / Detail By Document Number /

Detail by Entity Name

Florida Profit Corporation LOUMAX DEVELOPMENT, INC.

Filing Information

Document Number

P01000028001

FEI/EIN Number

59-3707151

Date Filed

03/19/2001

State

FL

Status

ACTIVE

Principal Address

312 SW 7TH AVE

OKEECHOBEE, FL 34974

Changed: 01/15/2007

Mailing Address

P.O. BOX 5501

FT LAUDERDALE, FL 33310

Registered Agent Name & Address

FISHMAN, MICHAEL

5064 NW 66 LN

CORAL SPRINGS, FL 33067

Officer/Director Detail

Name & Address

Title D

MARKUS, NEAL J 1110 OYSTERWOOD ST HOLLYWOOD, FL 33019

Title D

FISHMAN, MICHEAL S 5064 NW 66TH LANE CORAL SPRINGS, FL 33067

Annual Reports

Report Year File

Filed Date

FOR INC**PREPARED** DEVELOPMENT, SURVEYLOUMAX BOUNDARY

<u>DESCRIPTION:</u> LOTS 1 THROUGH 6, INCLUSIVE, BLOCK 190, OKEECHOBEE, ACCORDING TO THE PLAT THEREOF RECORDED IN PLAT BOOK 5, PAGE 5 OF THE PUBLIC RECORDS OF OKEECHOBEE COUNTY, FLORIDA.

AND

ALL OF BLOCK 191, OKEECHOBEE, ACCORDING TO THE PLAT THEREOF RECORDED IN PLAT BOOK 5, PAGE 5 OF THE PUBLIC RECORDS OF OKEECHOBEE COUNTY, FLORIDA.

A PORTION OF THE FLORIDA EAST COAST RAILWAY COMPANY RIGHT-OF-WAY, SINCE ABANDONED, AND OF NORTH CURVE STREET, SINCE ABANDONED, AS SHOWN ON PLAT OF FIRST ADDITION TO OKEECHOBEE, FLORIDA, AS RECORDED IN PLAT BOOK 5, PAGE 6, OF THE PUBLIC RECORDS OF OKEECHOBEE COUNTY, FLORIDA, AND BEING MORE PARTICULARLY DESCRIBED AS FOLLOWS: AND

COMMENCE AT THE INTERSECTION OF THE NORTH RIGHT—OF—WAY (R/W)
LINE OF SW 6TH STREET WITH THE WEST R/W OF SW 7TH AVENUE;
THENCE NORTH GOO'8'53" WEST ALONG THE WEST R/W LINE OF SAID SW
7TH AVENUE, A DISTANCE OF 76.17 FEET TO THE POINT OF BEGINNING;
THENCE SOUTH 89'49'42" WEST, A DISTANCE OF 199.99 FEET TO THE
INTERSECTION WITH THE NORTHERLY EXTENSION OF THE WEST LINE OF
BLOCK 251 OF SAID PLAT OF FIRST ADDITION TO OKECHOBEE; THENCE
NORTH GOO'8'48" WEST ALONG SAID NORTHERLY EXTENSION,
OF THE NORTH R/W LINE OF SW 4TH STREET; THENCE NORTH 89'47'29"
EAST ALONG SAID WESTERLY EXTENSION, A DISTANCE OF 60.00 FEET TO
THE NORTHWEST CORNER OF SW 4TH STREET; A DISTANCE OF
100.00 FEET TO THE WESTERLY EXTENSION, A DISTANCE OF 60.00 FEET TO
THE NORTHWEST CORNER OF SW 4TH STREET, A DISTANCE OF
100.00 FEET TO THE PUBLIC RECORDED IN PLAT
BOOK 5, PAGE ACCORDING TO THE PLAT THEREOF AS RECORDED IN PLAT
BOOK 5, PAGE ACCORDING TO THE PLAT THEREOF AS RECORDED OF
THE LEFT AND HAVING FOR ITS ELEMENTS, A CENTRAL ANGLE OF
27.36'08 AND A RADIUS OF 1230.00 FEET; THENCE SOUTHEASTERLY
ALONG SAID CURVE, AN ARC DISTANCE OF 582.55 FEET TO THE
SOUTHEAST CORNER OF BLOCK 191 OF SAID PLAT OF OKEECHOBEE;
THENCE SOUTH GOO'8'53" EAST ALONG THE WEST R/W LINE OF SAID SW
7TH AVENUE, A DISTANCE OF 23.65 FEET TO THE POINT OF BEGINNING.

- PROJECT SPECIFIC NOTES:

 1) UNLESS SHOWN OTHERWISE, ALL DIMENSIONS ARE CALCULATED(C) AND MEASURED(M).

 2) SITE ADDRESS: NOT ASSIGNED AT TIME OF SURVEY.

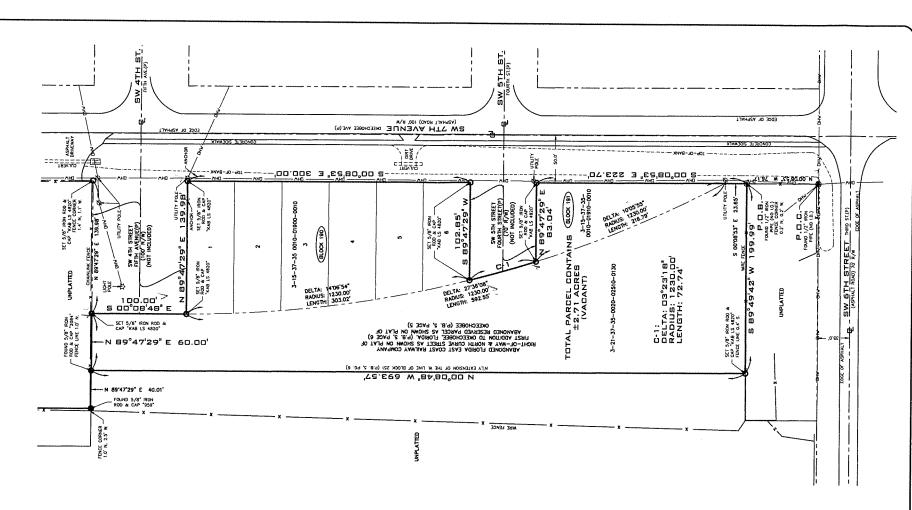
 3) F.I.R.M. ZONE: "X", MAP NO. 12093C0480C, DATED 07/16/15.

 4) THIS SURVEY IS NOT INTENDED TO DEPICT JURISDICTIONAL AREAS OR OTHER AREAS OF LOCAL CONCERN.

 5) SURVEYOR ASSUMES NO RESPONSIBILITY OR LIABILITY FOR THE ACCURACY OF EASEMENT DIMENSIONS SHOWN HEREON, THERE MAY BE OTHER EASEMENTS OR RESTRICTIONS THAT EFFECT THIS PARCE.

 6) THE SURVEY DEPICTED HERE IS NOT COVERED BY PROFESSIONAL LIABILITY INSURANCE. ADDITIONS OR DELETIONS TO SURVEY MAPS OR REPORTS BY OTHER THAN THE SIGNING PARTY OR PARTIES.

 7) DATE OF LAST FIELD SURVEY: 12/30/19.



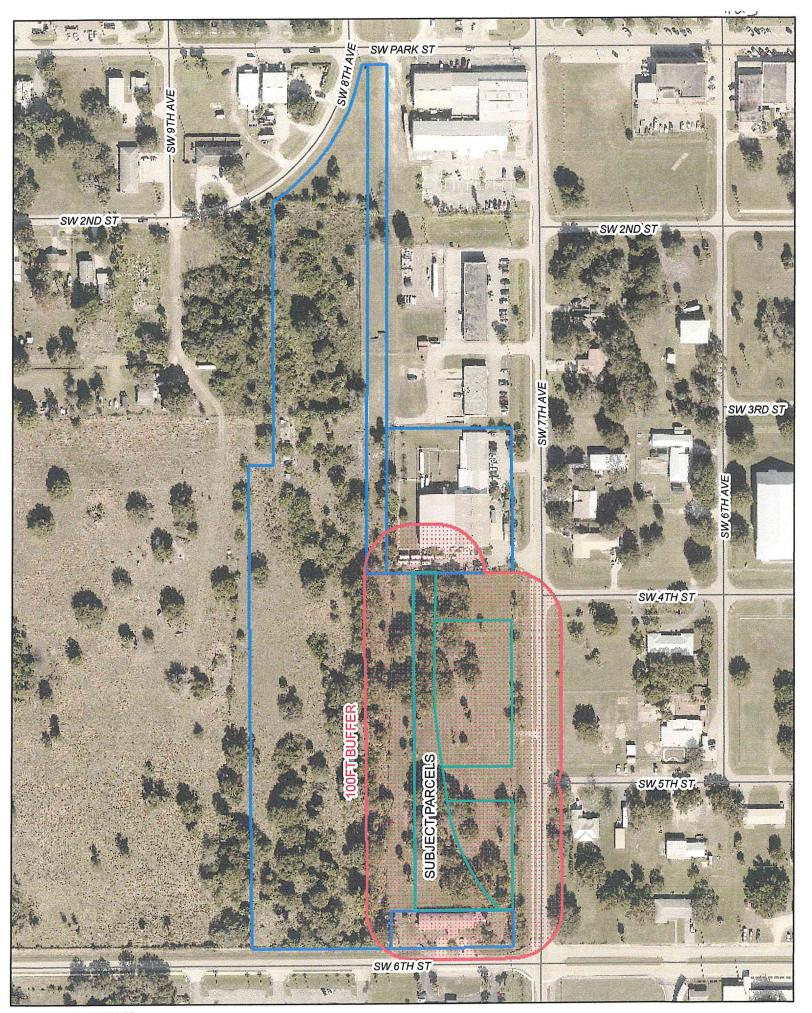
mination of ownership or restrictions affecting the lands shown was performed by the surveyor. The survey depicted here is prepared exclusively for those parties nated. No responsibility specifically named. Not valid without the signature and embossed sed of Fladido licensed surveyor and mapper #4820. There are no visible above ground encroachments except as shown and/or encroachments (if any) as part of this survey. This survey was prepared in accordance with and conforms to the standards of practice for professional surveyors and mappers as SERVICES, LLC STANDARD NOTES. No search of the public records for dete or liability is assumed by the surveyor for use by others no No attenney was made to locate underground improvements outlined in Chapter 50–17, Florido Administrative Code. PREPARED FOR THE EXCLUSIVE USE OF: SHEET NO: 1 OF SCALE: 1" = 60' JOB NO: 33421

DWG. DATE BY CK 01/02/20 WC KAB 01/31/20 WC RB DESCRIPTION BOUNDARY SURVEY REVISE LEGAL DESCRI FB/PG: 354/7 FILE: 33421 ELAGNG REFERENCE. THE WEST RICHIT-OF-WAY LINE OF SW 7TH NURNE IS TAKEN TO BEAR S GODGESS, E

Δ

TRADEWINDS SURVEYING S
200 S.W. 3rd Avenue
Okeechobee, FL. 34974
Tel: (863) 763-2887
Fax: (863) 763-4342
Email: kab.twps@yahoo.com

#20-001-R



PARCEL NUMBER	OWNER	ADDRESS 1	ADDRESS 2	CITY	ST	ZIP
2-21-37-35-0A00-00006-C000	HAVEN OF REST INC	32801 US HIGHWAY 441 N LOT 244		OKEECHOBEE	FL	349720296
2-21-37-35-0A00-00053-0000	SALRY RR	C/O CSX CORP	500 WATER ST J910	JACKSONVILLE	FL	332020000
2-21-37-35-0A00-00013-0000	DIOCESE OF PALM BEACH	ATTN REAL ESTATE DEPT	P O BOX 109650	PALM BEACH GARDENS	FL	334100000
3-21-37-35-0020-02510-0010	A CHILD'S WORLD CHILDCARE &	PRESCHOOL INC	703 SW 6TH ST	OKEECHOBEE	FL	349744288
3-15-37-35-0010-01970-0010	OKEECHOBEE COUNTY SCHOOL BOARD			OKEECHOBEE	FL	34972
3-21-37-35-0020-02510-0120	110 MARION ROAD INC	PO BOX 453511		MIAMI	FL	332453511
3-15-37-35-0010-01920-0100	HAMRICK SARAH REGINA REVOC TRU	P O BOX 837		OKEECHOBEE	FL	349730000
3-15-37-35-0010-01920-0070	UNDERWOOD WILLIAM L & KELLEY A	615 SW 5TH ST		OKEECHOBEE	FL	349744258
3-15-37-35-0010-01920-0040	UNDERWOOD WILLIAM L & KELLEY A	615 SW 5TH ST		OKEECHOBEE	FL	349744258
3-15-37-35-0010-01920-0010	SCHOOLEY KEVIN L & DEBORAH S	2139 SW 22ND CIR N		OKEECHOBEE	FL	349745701
3-15-37-35-0010-01890-0010	KNISELY LINDA RUCKS & ROBERT	601 SW 4TH STREET		OKEECHOBEE	FL	34974
3-15-37-35-0010-01790-0080	HILL JUDITH E	635 SW 85TH AVE	**************************************	OKEECHOBEE	FL	34974
3-15-37-35-0010-01790-0060	CREECH DANIEL B	406 SW 2ND STREET		OKEECHOBEE	FL	34974
2-21-37-35-0A00-00005-0000	LOUMAX DEVELOPMENT INC	PO BOX 5501		FT LAUDERDALE	FL	33310
3-15-37-35-0010-01790-0010	BELIEVERS FELLOWSHIP	P O BOX 653		OKEECHOBEE	FL	34973
2-21-37-35-0A00-00001-A000	OKEECHOBEE PLAZA PROPERTIES	MANAGEMENT LLC	4285 21ST STREET SW	VERO BEACH	FL	32968
2-21-37-35-0A00-00001-A000	OKEECHOBEE PLAZA PROPERTIES	MANAGEMENT LLC	4285 21ST STREET SW	VERO BEACH	FL	32968
3-15-37-35-0010-01890-0100	SCHOOLEY KEVIN L & DEBORAH S	604 SW 5TH STREET		OKEECHOBEE	FL	34974
3-15-37-35-0010-01890-0040	SCHOOLEY KEVIN L & DEBORAH S	2139 SW 22ND CIR N		OKEECHOBEE	FL	349745701

Petition No. <u>20-001-R</u>

Affidavit Attesting to the Completeness and Accuracy of the List of Surrounding Property Owners

I hereby certify under the penalty of law or the revocation of the requeste knowledge and belief, the attached list constitutes the complete and	
addresses, and parcel identification numbers of all parcels and tracts with	
intervening streets, alleys, or waterways, of the perimeter of the lands wh	
but held under the same ownership as, the lands subject to the application	
list constituting a portion of that application. This affidavit is made based	
Property Appraiser of Okeechobee County as ofDECEMBER 19TH	
Assertions made to me by members of that Office that the information	
information available to that office. I therefore attest to this	day of
Pecember, 2019.	
A desired to the second	12/19/19
Signature of Applicant	Date
NEAL MARKUS	
Name of Applicant (printed or typed)	
Sworn to and subscribed before me this/9day of	,
known-to me DEAL THARICUS or produced	as identification and
did not take an oath.	
\mathcal{A}	
Theresa I ferand	Seal:
Notary Public, State of Florida THERESA GER MY COMMISSION # G	•
EXPIRES August 11	

Okeechobee County Property Appraiser

Mickey L. Bandi

2019 Certified Values

updated: 1/2/2020

Parcel: << 3-15-37-35-0010-01910-0010 >>

Tax District 50

Owner & P	roperty Info		a. Se di di distanza all'alle di comme la ten mada d'Aria na long sici formali (16 pp d pp d tr					
Owner	Owner SPRADLEY RUTH G & NEMEC GALE B %NEMEC CHILDREN'S TRUST 5243 EUROPA DR UNIT P BOYNTON BEACH, FL 334370000							
Site	SW 6TH ST, OKE	ECHOBEE						
Description*	CITY OF OKEECH	DBEE ALL BLOC	K 191					
Area	0.409 AC	S/T/R	15-37-35					

^{*}The Description above is not to be used as the Legal Description for this parcel

Use Code** VACANT (000000)

Property & Assessment Values 2018 Certified Values 2019 Certified Values Mkt Land (1) \$25,087 Mkt Land (1) \$25,087 \$0 Ag Land (0) Ag Land (0) \$0 \$0 Building (0) Building (0) \$0 XFOB (0) \$0 XFOB (0) \$0 \$25,087 Just Just \$25,087 Class \$0 Class \$0 Appraised \$25,087 Appraised \$25,087 SOH Cap [?] \$0 SOH Cap [?] \$0 Assessed \$25,087 Assessed \$25,087 Exempt \$0 Exempt \$0 county:\$25,087 county:\$25,087 city:\$25,087 Total city:\$25,087 Total other:\$25,087 Taxable other:\$25,087 **Taxable** school:\$25,087 school:\$25,087

Note: Property ownership changes can cause the Assessed value of the property to reset to full Market value, which could result in higher property taxes.

Aerial Viewer	Pictometery	Google Maps	
201920	18 2017	2015 2014	Sales
+		SW/TH AVE	
	100		

Sales History						
Sale Date	Sale Price	Book/Page	Deed	V/I	Quality (Codes)	RCode
8/1/1990	\$0	(316/1436)	WD	V	U	03

■ Building Characteristics								
Bldg Sketch Bldg Item Bldg Desc* Year Blt Base SF Actual SF Bldg Value								
The second of the color of the second	NONE							

Extra Features & Out Buildings (Codes)								
Code	Desc	Year Blt	Value	Units	Dims	Condition (% Good)		

▼ Land Breakdown								
Land Code	Desc	Units	Adjustments	Eff Rate	Land Value			
161CI2	CITY LT (MKT)	223.000 FF - (0.409 AC)	1.00/1.00 1.00/1.00	\$112	\$25,087			

© Okeechobee County Property Appraiser I Mickey L. Bandi I Okeechobee, Florida I 863-763-4422

by: GrizzlyLogic.com

in any legal transaction.

**The <u>Use Code</u> is a Dept. of Revenue code. Please contact Okeechobee County Planning & Development at 863-763-5548 for zoning info.

Aerial Viewer

Pictometery

Google Maps

Okeechobee County Property Appraiser

Mickey L. Bandi

Parcel: << 3-15-37-35-0010-01900-0010

,	(>	>		
	energy of	to a constant	-	-
200		14.	e	1

Owner & P	roperty Info	Resu	lt: 1 of 3
Owner	SPRADLEY RUTH (%NEMEC CHILDRE 608 HARBOUR POII GREENACRES, FL	N'S TRUST NTE WAY	LE B
Site	SW 7TH AVE, OKEE	CHOBEE	
Description*	CITY OF OKEECHOBI	EE LOTS 1 TO 6	INC BLOCK
Area	0.86 AC	S/T/R	15-37-35
Use Code**	VACANT (000000)	Tax District	50

^{*}The Description above is not to be used as the Legal Description for this parcel

Property & Assessment Values 2018 Certified Values 2019 Certified Values Mkt Land (1) \$41,850 Mkt Land (1) \$41,850 Ag Land (0) \$0 Ag Land (0) \$0 Building (0) \$0 Building (0) \$0 XFOB (0) \$0 XFOB (0) \$0 Just \$41,850 Just \$41,850 Class \$0 Class \$0 \$41,850 \$41,850 Appraised Appraised SOH Cap [?] \$0 SOH Cap [?] \$0 \$41,850 Assessed \$41,850 Assessed Exempt \$0 Exempt \$0 county:\$41,850 county:\$41,850 city:\$41,850 Total city:\$41,850 Total Taxable other:\$41,850 Taxable other:\$41,850 school:\$41,850 school:\$41,850

Note: Property ownership changes can cause the Assessed value of the property to reset to full Market value, which could result in higher property taxes.

2019 Certified Values

updated: 1/2/2020

2019	2018	2017	2014	Sales	
+ -				SW 7TH AVE	

Sales History						
Sale Date	Sale Price	Book/Page	Deed	V/I	Quality (Codes)	RCode
8/1/1990	\$0	(316/1436)	WD	V	U	03
4/6/1964	\$0	80/0731	QC	V	U	03
2/18/1964	\$0	79/0499	QC	V	U	03
2/17/1964	\$0	79/0497	QC	V	U	03

Building Chara	cteristics					
Bldg Sketch	Bldg Item	Bldg Desc*	Year Blt	Base SF	Actual SF	Bldg Value
THE RESIDENCE OF LINEAR VIEW AND ADDRESS OF THE PROPERTY OF TH		The state of the s	NONE		and the second s	

▼ Extra Fe	eatures & Ou	ut Buildings (Co	odes)			
Code	Desc	Year Blt	Value	Units	Dims	Condition (% Good)
An anti-place in the control of the	Albania minimi mangangan mangan mangan dipuncia, bishtan dipu	The state of the s	and the property of the second	NONE	g da aug a audit days neg si nayan ayn aen genram en raman ngan sin da fa fisis na muya. Yinfi n	

Land Brea	akdown				
Land Code	Desc	Units	Adjustments	Eff Rate	Land Value
1	Control of the contro				

in any legal transaction.

**The <u>Use Code</u> is a Dept. of Revenue code. Please contact Okeechobee County Planning & Development at 863-763-5548 for zoning info.

1/6/2020

Okeechobee County Property Appraiser

161Cl2 CITY LT (MKT) 300.000 FF - (0.860 AC) 1.00/1.00 1.00/1.00 \$140 \$41,850

Search Result: 1 of 3

© Okeechobee County Property Appraiser I Mickey L. Bandi | Okeechobee, Florida | 863-763-4422 by: GrizzlyLogic.com

Okeechobee County Property Appraiser Mickey L. Bandi

2019 Certified Values updated: 1/2/2020

Parcel: << 3-21-37-35-0020-02510-0130 >>>

roperty Info		
%NEMEC CHILDREN' 608 HARBOUR POINT	'S TRUST TE WAY	LE B
SW 6TH ST, OKEECH	OBEE	***************************************
RAILWAY COMPANY RICABANDONED, AND OF I SINCE ABANDONED, AS FIRST ADDITION TO OK RECORDED IN PLAT BO	GHT-OF-WAY, NORTH CURV S SHOWN ON (EECHOBEE, I DOK 2, PAGE 2	SINCE E STREET, PLAT OF FLORIDA, AS 26, OF THE
1.6 AC	S/T/R	21-37-35
VACANT (000000)	Tax District	50
	SPRADLEY RUTH G %NEMEC CHILDREN 608 HARBOUR POINT GREENACRES, FL 33 SW 6TH ST, OKEECH THAT PORTION OF THE RAILWAY COMPANY RI ABANDONED, AND OF SINCE ABANDONED, AS FIRST ADDITION TO OF RECORDED IN PLAT BO PUBLIC RECORDS OF S 1.6 AC	SPRADLEY RUTH G & NEMEC GA %NEMEC CHILDREN'S TRUST 608 HARBOUR POINTE WAY GREENACRES, FL 334130000 SW 6TH ST, OKEECHOBEE THAT PORTION OF THE FLORIDA EA RAILWAY COMPANY RIGHT-OF-WAY, ABANDONED, AND OF NORTH CURV SINCE ABANDONED, AS SHOWN ON FIRST ADDITION TO OKEECHOBEE, I RECORDED IN PLAT BOOK 2, PAGE 2 PUBLIC RECORDS OF SAINTmore> 1.6 AC S/T/R

in any legal transaction.

**The <u>Use Code</u> is a Dept. of Revenue code. Please contact Okeechobee County Planning & Development at 863-763-5548 for zoning info.

Property &	Assessment Va	lues	
2018 Cer	tified Values	2019 Cer	tified Values
Mkt Land (1)	\$15,600	Mkt Land (1)	\$16,800
Ag Land (0)	\$0	Ag Land (0)	\$0
Building (0)	\$0	Building (0)	\$0
XFOB (0)	\$0	XFOB (0)	\$0
Just	\$15,600	Just	\$16,800
Class	\$0	Class	\$0
Appraised	\$15,600	Appraised	\$16,800
SOH Cap [?]	\$0	SOH Cap [?]	\$0
Assessed	\$15,600	Assessed	\$16,800
Exempt	\$0	Exempt	\$0
Total Taxable	county:\$15,600 city:\$15,600 other:\$15,600 school:\$15,600	12 C 1000	county:\$16,800 city:\$16,800 other:\$16,800 school:\$16,800

Note: Property ownership changes can cause the Assessed value of the property to reset to full Market value, which could result in higher property taxes.

Aerial Viev	ver Pi	ctometery	Googl	e Maps	
2019	2018	2017	2015	2014	Sales
			SW 7TH AVE		

Sales History						
Sale Date	Sale Price	Book/Page	Deed	V/I	Quality (Codes)	RCode
8/1/1990	\$0	(316/1436	WD	V	U	03

	-		ner process to a contragation contract	and the second s		-
Bldg Sketch	Bldg Item	Blda Desc*	Year Blt	Base SF	Actual SF	Bldg Value

Extra F	eatures & O	ut Buildings (C	odes)	and a second section of the desiration of the second section of the second	a att visike til fly og system som skelere att flytte at troughe system til sitt ke til ste	
Code	Desc	Year Blt	Value	Units	Dims	Condition (% Good)
nga mangganga di manangan an perdambangan daka mengangan daka mengangan daka mengangan daka mengangan dakan mengan	and a construction of the			NONE	A CONTRACTOR OF THE PARTY OF TH	

Land Breakdow	'n		and the second and the second		
Land Code	Desc	Units	Adjustments	Eff Rate	Land Value
A CONTRACTOR OF THE PROPERTY O					The second secon

961CAC NON/CONFG (MKT) 1.600 AC 1.00/1.00 1.00/0.75 \$10,500 \$16,800

© Okeechobee County Property Appraiser I Mickey L. Bandi I Okeechobee, Florida I 863-763-4422 by: GrizzlyLogic.com



Staff Report Rezoning Request

Prepared for: The City of Okeechobee

Applicant: Neal Markus

Loumax Development Inc

Address: 500-600 Block of SW 7th Avenue

Petition No.: 20-001-R



General Information

Applicant Owner	Neal Markus, Loumax Development Inc Ruth G. Spradley & Gale B. Nemec
Applicant Address	PO Box 5501, Fort Lauderdale, FL 33310
Applicant Email Address	njmarkus@gmail.com
Site Address	500-600 Block of SW 7 th Avenue
Parcel Identification	3-15-37-35-0010-01910-0010 3-15-37-35-0010-01900-0010 3-21-37-35-0020-02510-0130
Contact Person	Steven L. Dobbs
Contact Phone Number	863.824.7644
Contact Email Address	sdobbs@stevedobbsengineering.com

Request

The matter before the Local Planning Agency and City Council is an application to rezone three vacant parcels of land totaling 2.87 acres from Residential Multiple Family to Industrial. The properties are bounded by SW 7th Ave on the east side, SW 6th Street on the south side and the Applicants existing industrial facility to the north. The Applicant has stated that the reason for these requests is expansion of existing industrial operations. According to the Applicant's representative, the current operations include manufacturing of compressed air canisters.

The subject property is designated Single Family and Multi-Family Residential on the Future Land Use Map. The Applicant has submitted a concurrent request for a small scale future land use map amendment to change the designation of these same parcels to Industrial on the City's Future Land Use Map.

The current and proposed Future Land Use designations, zoning, existing use, and acreage of the subject property and surrounding properties are shown in the following tables and on the maps.

Future Land Use, Zoning and Existing Use

	Existing	Proposed
Future Land Use	Single Family and Multi-Family Residential	Industrial
Zoning	Residential Multiple Family	Industrial
Use of Property	Vacant	Industrial
Acreage	2.87 acres	2.87acres



Future Land Use, Zoning, and Existing Uses on Surrounding Properties

	Future Land Use	Industrial		
North	Zoning	Industrial		
	Existing Use	Loumax Development		
	Future Land Use	Single Family Residential		
East	Zoning	Residential Multiple Family		
	Existing Use	Single Family Home and Vacant		
	Future Land Use	Multi-Family Residential		
South	Zoning	Residential Multiple Family		
	Existing Use	Childcare Facility		
	Future Land Use	Multi-Family Residential		
West	Zoning	Residential Multiple Family		
	Existing Use	Vacant and Pending Residential Apartment Complex		

Analysis

Section 70-340 of the Land Development Regulations requires that the reviewing body find that an application for rezoning meets each of the following conditions. The Applicant has provided brief comments to each of the required findings. These are repeated below in Times Roman typeface exactly as provided by the Applicant. Staff has made no attempt to correct typos, grammar, or clarify the Applicant's comments. Staff comments are shown in this Arial typeface.

1. The proposed rezoning is not contrary to Comprehensive Plan requirements.

<u>Applicant Comment:</u> "The proposed request in not contrary to the Comprehensive plan requirements and is currently zoned Residential Multiple Family and the surrounding properties are zoned industrial, single family and multi-family."

<u>Staff Comment:</u> The property to the north of these parcels is industrial but the remainder of the surrounding properties hold residential designations on the City's Future Land Use Map and the City's Zoning Map. While much of the directly adjacent land is vacant, there exists one single family residence and a preschool across SW 7th Ave from these parcels. Other single family residences exist nearby and a new multi-family apartment project has been approved nearby as well.

The Applicant currently owns and operates a 1.6 acre industrial site to the north of these subject parcels, which is one of only a few industrial properties south of Park Street in the City. We are not recommending approval of the Applicant's requested Future land use amendment because expansion of the Industrial Future Land Use in this area would be out of character with the predominantly residential nature of the surrounding neighborhood and is therefore inconsistent with the existing pattern of development and Future Land Use Objective 12 of the City's Comprehensive Plan. Additionally, if the City Council does not approve the



Applicant's concurrent small scale future land use map amendment, then this rezoning request cannot be approved either.

2. The proposed use being applied for is specifically authorized under the zoning district in the Land Development Regulations."

<u>Applicant Comment:</u> "The proposed of expanding of Industrial projects on Industrially zoned land is specifically authorized under the proposed zoning district in the Land Development Regulations."

<u>Staff Comment:</u> Manufacturing of non-explosive products is a permitted use in the Industrial zoning district.

3. The proposed use will not have an adverse effect on the public interest.

<u>Applicant Comment:</u> "The proposed land use change should have a positive impact on the public interest to develop land that has access to all utilities and roads and bring the land value up as a developed parcel instead of undeveloped."

<u>Staff Comment:</u> Expansion of the Applicant's existing operations could have positive impacts on the public interest by bringing additional jobs to the community and increasing the tax base of the City. However, allowing the expansion of industrial zoning and industrial uses could have an adverse impact in this predominantly residential neighborhood and could have an adverse impact on investment in residential development in this area.

4. The proposed use is appropriate for the location proposed, is reasonably compatible with adjacent land uses, and is not contrary or detrimental to urbanizing land use patterns.

<u>Applicant Comment:</u> "The proposed use is appropriate for the location and compatible with the adjacent land uses."

<u>Staff Comment:</u> If this rezoning request is approved, it would allow for expansion of industrial uses farther into an area that is predominantly residential. Industrial is typically one of the least compatible land uses to residential. In addition to the use the specific manufacturing use that the applicant is proposing at this location, it is important to consider the other uses that would be permitted according to the Industrial zoning district regulations including:

- Manufacturing, processing, except those which produce explosives
- Mechanical and repair services
- Bulk storage of nonhazardous material.
- Outdoor sales and storage, building contractor
- Wholesale sales and distribution
- Enclosed warehouse and storage
- Commercial laundry, dry cleaner
- Auto service station, car wash
- Radio, television or cable reception, transmission or operational facilities.
- Public utility.
- Public facility
- Water treatment services, (including storage of chemicals for use and/or retail sale)
- Pest control (including storage of chemicals for use and/or retail sale)
- Medical marijuana dispensary



5. The proposed use will not adversely affect property values or living conditions, or be a deterrent to the improvement or development of adjacent property.

<u>Applicant Comment:</u> "The proposed use should positively impact property values, living conditions and be an improvement to the adjacent property and develop previously undeveloped land."

<u>Staff Comment:</u> There are currently several vacant residentially zoned properties adjacent to the subject parcels. Approval of this rezoning request could affect the likeliness of those properties to be developed and could thereby affect the value of those properties. Additional heavy truck traffic in this neighborhood could also affect the living conditions of the nearby residents.

6. The proposed use can be suitably buffered from surrounding uses, so as to reduce the impact of any nuisance or hazard to the neighborhood.

<u>Applicant Comment:</u> "The proposed use can be suitably buffered from surrounding unlike uses to the south and west. The parcel is bounded to the east by SW 7th Avenue. To the north is the applicant's Industrial Property."

<u>Staff Comment:</u> Depending on the specific activities involved, buffering can be used to alleviate some of the potential impacts of industrial uses. However, buffering will not reduce the impacts of increased heavy truck traffic in this predominantly residential neighborhood.

7. The proposed use will not create a density pattern that would overburden public facilities such as schools, streets, and utility services.

<u>Applicant Comment:</u> "The use will not create density patterns that would overburden any public facilities. The potential development impacts will be within the already available amenities."

<u>Staff Comment:</u> Potential demand for schools and recreation facilities would be reduced if this rezoning is approved. Potential demand for water, sewer and solid waste is likely to increase. Additional vehicle trips are also projected. However, approval of this request is not likely to create a density pattern that will overburden facilities.

8. The proposed use will not create traffic congestion, flooding or drainage problems, or otherwise affect public safety.

<u>Applicant Comment:</u> "The proposed use will not impact traffic congestion as this is already a heavily traveled street with adequate capacity for the additional traffic. To the east there is a major ditch to the east where the parcel will drain into SW 7th Avenue ditch, a major collector in the City that discharges directly into the Rim Canal adjacent to Lake Okeechobee. This project will not adversely affect public safety."

<u>Staff Comment:</u> There is no reason to doubt the Applicant's comments on this finding. Drainage issues would be considered at time of site plan review.



9. The proposed use has not been inordinately burdened by unnecessary restrictions.

<u>Applicant Comment:</u> "The proposed use has not been inordinately burdened by unnecessary restrictions."

<u>Staff Comment:</u> The proposed use has not been inordinately burdened by unnecessary restrictions.

Recommendation

Based on the foregoing analysis, we find the requested rezoning to Industrial to be inconsistent with the City's Comprehensive Plan. We have reservations regarding the compatibility with adjacent uses and do not find it consistent with the urbanizing pattern of the area. Therefore, we **cannot** recommend approval of the Applicant's rezoning request.

Additionally, we have not recommended approval of the Applicant's concurrent request for a future land use map amendment of these parcels. If the Council does not approve that request, then this rezoning request cannot be approved either.

Submitted by:

Ben Smith, AICP

Sr. Planner

February 11, 2020

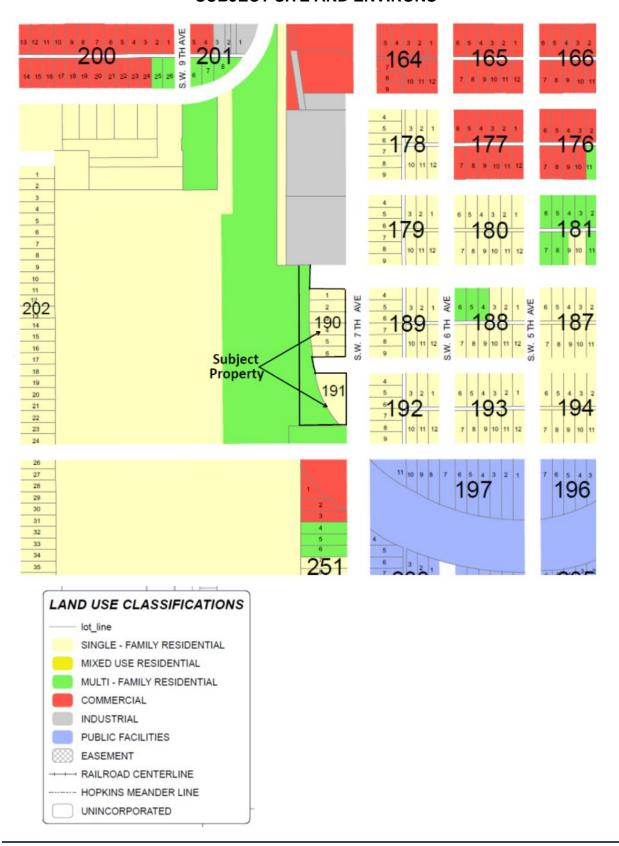
Planning Board Public Hearing: February 20, 2020 City Council Public Hearing: (tentative) March 17, 2020

Attachments: Future Land Use, Subject Site & Environs

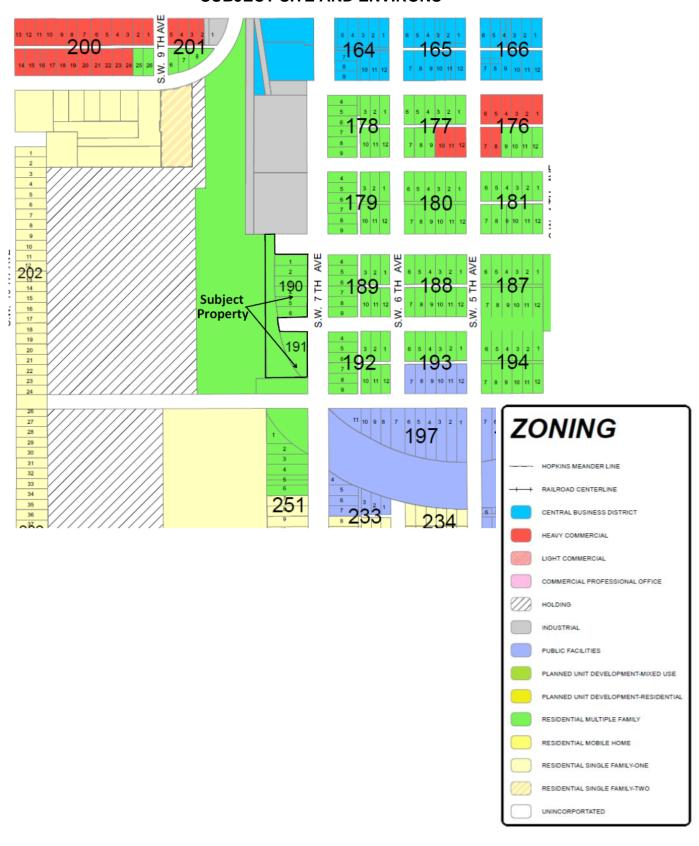
Zoning, Subject Site & Environs Aerial, Subject Site & Environs



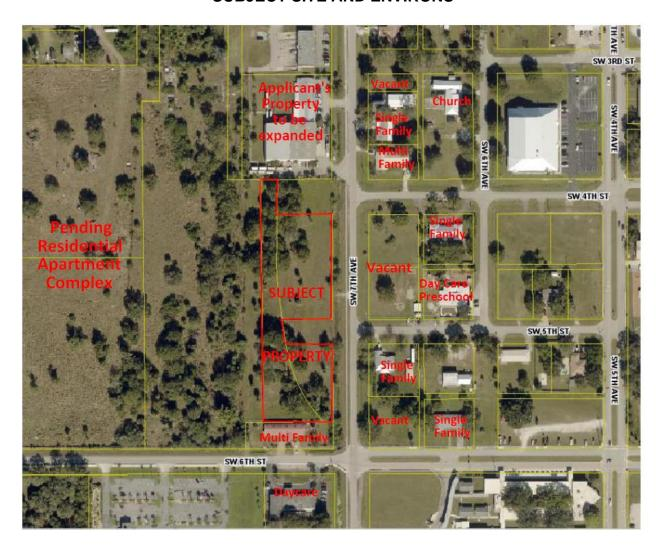
FUTURE LAND USE SUBJECT SITE AND ENVIRONS



ZONING SUBJECT SITE AND ENVIRONS



AERIAL SUBJECT SITE AND ENVIRONS





ORDINANCE NO. 1214

AN ORDINANCE OF THE CITY OF OKEECHOBEE, FLORIDA; AMENDING THE OFFICIAL ZONING MAP OF THE CITY OF OKEECHOBEE BY REZONING A CERTAIN TRACT OF LAND MORE PARTICULARLY DESCRIBED HEREIN, FROM RESIDENTIAL MULTIPLE-FAMILY TO CENTRAL BUSINESS DISTRICT (PETITION NO. 20-002-R); AMENDING THE ZONING MAP ACCORDINGLY; PROVIDING FOR CONFLICT; PROVIDING FOR SEVERABILITY; AND PROVIDING FOR AN EFFECTIVE DATE.

- **WHEREAS**, the City Council of the City of Okeechobee, Florida has adopted Ordinance No. 402 in which a revised Official Zoning Map was adopted for said City; and
- WHEREAS, Best Value Real Estate, LLC has heretofore filed Petition No. 20-002-R, pursuant to the Land Development Regulations of the City of Okeechobee for the purpose of rezoning a certain tract of land consisting of approximately 0.50 acres from Residential Multiple-Family to Central Business District; and
- **WHEREAS**, said Petition was reviewed by the City's Planning Consultant who determined, based on initial findings and review provided by the Applicant, that such Petition is consistent with the Comprehensive Plan; and
- **WHEREAS**, said Petition being reviewed by the City's Planning Board at a duly advertised Public Hearing held on May 21, 2020, determined that such Petition is consistent with the Comprehensive Plan; and
- **WHEREAS**, the City Council agreed with the recommendation of the Planning Board and hereby finds such Petition No. 20-002-R to be consistent with the City's Comprehensive Plan and deems it in the best interest of the inhabitants of said City to amend aforesaid revised Zoning Map as hereinafter set forth.
- **NOW, THEREFORE**, be it ordained before the City Council of the City of Okeechobee, Florida; presented at a duly advertised public meeting; and passed by majority vote of the City Council; and properly executed by the Mayor or designee, as Chief Presiding Officer for the City; that:

SECTION 1: LEGAL DESCRIPTION.

The following described land consisting of approximately 0.50 acres, as the subject property, located in the City of Okeechobee, to-wit:

CITY OF OKEECHOBEE BEGINNING AT THE NORTHEAST CORNER OF LOT 2, BLOCK 171, TOWN OF OKEECHOBEE, ACCORDING TO THE PLAT THEREOF RECORDED IN PLAT BOOK 5, PAGE 5, OF THE PUBLIC RECORDS OF OKEECHOBEE COUNTY, FLORIDA, AND RUN SOUTH ALONG THE EAST LINE OF LOT 2, AFORESAID A DISTANCE OF 142.50-FEET; THENCE WEST PARALLEL TO SOUTH PARK STREET TO THE INTERSECTION OF THE WEST LINE OF LOT 3, BLOCK 171 EXTENDED SOUTH; THENCE NORTH ALONG SAID EXTENDED WEST LINE A DISTANCE OF 142.50-FEET TO THE SOUTH BOUNDARY OF SOUTH PARK STREET; THENCE EAST ALONG THE SOUTH BOUNDARY OF SOUTH PARK STREET TO THE POINT OF BEGINNING. SAID LANDS ALSO DESCRIBED AS FOLLOWS: LOTS 2 AND 3, BLOCK 171, TOWN OF OKEECHOBEE, ACCORDING TO PLAT THEREOF RECORDED IN PLAT BOOK 5, PAGE 5, OF THE PUBLIC RECORDS OF OKEECHOBEE COUNTY, FLORIDA, ALSO THAT PART OF NORTH CURVE STREET AND PART OF THE FORMER BUT NOW ABANDONED FLORIDA EAST COAST RAILROAD RIGHT-OF-WAY AS SHOWN ON PLAT OF FIRST ADDITION TO TOWN OF OKEECHOBEE, RECORDED IN PLAT BOOK 3, PAGE 26, OF THE PUBLIC RECORDS OF ST. LUCIE COUNTY, FL, LYING SOUTH OF AND ADJACENT TO SAID LOTS 2 AND 3, BLOCK 171, TOWN OF OKEECHOBEE AFORESAID; together with

LOT 4, BLOCK 171, TOWN OF OKEECHOBEE, ACCORDING TO THE PLAT THEREOF RECORDED IN PLAT BOOK 5, PAGE 5, OF THE PUBLIC RECORDS OF OKEECHOBEE COUNTY, FLORIDA. ALSO THAT PART OF NORTH CURVE STREET AS SHOWN ON PLAT OF FIRST ADDITION TO TOWN OF OKEECHOBEE, RECORDED IN PLAT BOOK 3, PAGE 26, OF THE PUBLIC RECORDS OF ST. LUCIE COUNTY, FLORIDA, LYING SOUTH OF AND ADJACENT TO SAID LOT 4, BLOCK 171, TOWN OF OKEECHOBEE, ACCORDING TO THE PLAT THEREOF RECORDED IN PLAT BOOK 5, PAGE 5, OF THE PUBLIC RECORDS OF

OKEECHOBEE COUNTY, FLORIDA, AND LYING NORTH OF THE FOLLOWING DESCRIBED LINE: COMMENCE AT THE NORTHEAST CORNER OF LOT 2 OF SAID BLOCK 171; THENCE SOUTH 00°01'50" WEST, A DISTANCE OF 142.50-FEET; THENCE SOUTH 90°00'00" WEST, A DISTANCE OF 100.00-FEET TO THE SOUTHERLY EXTENSION OF THE EAST LINE OF SAID LOT 4 AND THE POINT OF BEGINNING; THENCE CONTINUE SOUTH 90°00'00" WEST, A DISTANCE OF 34.64-FEET TO THE POINT OF TERMINUS.

SECTION 2: ZONING MAP AMENDMENT.

That the aforesaid Revised Zoning Map of the City of Okeechobee be amended to reflect the subject properties to be changed from Residential Multiple-Family to Central Business District.

SECTION 3: CONFLICT.

All ordinances or parts of ordinances in conflict herewith are hereby repealed.

SECTION 4: **SEVERABILITY.**

If any provision or portion of this Ordinance is declared by any court of competent jurisdiction to be void, unconstitutional, or unenforceable, then all remaining provisions and portions of this ordinance shall remain in full force and effect.

SECTION 5: EFFECTIVE DATE.

This Ordinance shall become effective immediately upon adoption.

INTRODUCED for First Reading and set for Fi 2020.	nal Public Hearing on this <u>16th</u> day of <u>June</u> ,
ATTEST:	Dowling R. Watford, Jr., Mayor
Lane Gamiotea, CMC, City Clerk	
PASSED AND ADOPTED after Second and Fin	al Public Hearing this <u>7th</u> day of <u>July, <u>2020</u>.</u>
ATTEST:	Dowling R. Watford, Jr., Mayor
Lane Gamiotea, CMC, City Clerk	
REVIEWED FOR LEGAL SUFFICIENCY:	
John J. Fumero, City Attorney	

_	of Okeechobee	Date: 3-12-6	20	Petitior	ı No.	20-006	λK,
	neral Services Department	Fee Paid:		Jurisdio	ction:	PB+CC	
	S.E. 3 rd Avenue, Room 101	1 st Hearing:	5-21-20	2 nd Hea	aring:	6-16-20 8	7-7-20
	echobee, Florida 34974-2903 one: (863) 763-3372, ext. 9820	Publication Dat				,	
	: (863) 763 - 1686	Notices Mailed:			***************************************		
	Rez	one, Special Ex APPLICANT			ų i		
1	Name of property owner(s): Best \						
2	Owner mailing address: 407 Sain	t Andrews Dr B	Belleair, F	L 33756-193	5		
3	Name of applicant(s) if other than	owner Dillon Mo	ore				
4	Applicant mailing address: 407 Sa	aint Andrews D	r Belleai	r, FL 33756-1	935		
	E-mail address: dmoore@bestvalu	uehealthcare.cor	n				
5	Name of contact person (state rela	ationship): Dillon	Moore,	Chief Financi	al Offi	cer	
6	Contact person daytime phone(s)	251-802-9996					
- 10-1 14		PROPERTY	INFORM	ATION .		Transfer Co.	
	Property address/directions to pro			State Authorities Considered American State (1975) and the early in the American	an a	en de, he ille europe demonstrate and southernoon confliction of Africa.	and the second s
7	204 SE Park St Okeechobee, FL 3497	+ SEPark	37				
	Describe current use of property:						
•	Medical Office						
8	Wisdings Silver						
	 Describe improvements on proper	tv (number/tvne	huildings	dwelling units	OCCII	nied or vaca	nt etc
	1 Office/Medical Office	• •	•	J		•	111, 010.
9	T Gillies Misalear Gillie	o, c arronnig a	into, our	onay in acc,			
	Source of potable water: City	Method of sev	wage disp	osal: City			
10	Approx. acreage: 0.5 ✓	Is property in	a platted	subdivision?	Yes,	City of Oke	echobee
	Is there a use on the property that	is or was in viola	ation of a	city or county o	rdinan	ice? If so, de	escribe:
11	No						
12	Is a pending sale of the property s	ubject to this app	olication b	eing granted?	No		
	Describe uses on adjoining proper North: City Road/City Office/Public I	rty to the North:	East:	Office Building			
13	South: Assisted Living Facility	Right Of Way	West:	City Road/Ret	ail Sto	res	
	, , , , , , , , , , , , , , , , , , ,						
14	Existing zoning: Residential Multi-Fam	hily Future Land l	Jse class	ification: Comme	ercial		
15	Have there been any prior rezonin						•
	property? (x)No ()Yes. If	yes provide date	e, petition	number and na	ature o	ı approval.	
16	Request is for: (x) Rezone () Special Ex	ception	() Variance	9		
17	Parcel Identification Number: Parc	el 1: 3-15-37-35	-0010-01	710-0020 (Prac	ctice)	V	

Parcel 2: 3-15-37-35-0010-01710-0040 (Adjoining vacant lot)

(Rev 2/2019) Page 1 of 11

	1, 1,1	REQUIRED ATTACHMENTS
✓	18	Applicant's statement of interest in property: Owner
		Non-refundable application fee: Rezoning: \$850 plus \$30/acre; Special Exception: \$500 plus \$30/acre; Variance: \$500
	19	Note: Resolution No. 98-11 Schedule of Land Development Regulation Fees and Charges B When the cost for advertising publishing and mailing notices of public hearings exceeds the established fee, or when a professional consultant is hired to advise the city on the application, the applicant shall pay the actual costs.
\checkmark	20	Last recorded warranty deed: 8/23/2019
/	21	Notarized letter of consent from property owner (if applicant is different from property owner)
√	22	Three property surveys (one no larger than 11x17) containing: a. Certified boundary survey, date of survey, surveyor's name, address and phone number b. Legal description of property pertaining to the application
-		c. Computation of total acreage to nearest tenth of an acre
\checkmark	23	List of surrounding property owners with addresses and location sketch of the subject property. See the Information Request Form from the Okeechobee Property Appraiser's Office (attached)
	24	Affidavit attesting to completeness and correctness of the list (attached)
	25	Completed specific application and checklist sheet for each request checked in line 15

Confirmation of Information Accuracy

I hereby certify that the information in this application is correct. The information included in this application is for use by the City of Okeechobee in processing my request. False or misleading information may be punishable by a fine of up to \$500.00 and imprisonment of up to 30 days and may result in the denial of this application.

Signature	Printed Name	Date
and the second	Dillon Moore	01/30/2020

For questions relating to this application packet, call General Services Dept. at (863)-763-3372, Ext. 9820

	ADDITIONAL INFORMATION REQUIRED FOR A REZONING
A	Current zoning classification: Residential Multi-Family Requested zoning classification Central Business District
В	Describe the desired permitted use and intended nature of activities and development of the property? Operation of existing Medical Office
C	Is a Special Exception necessary for your intended use? (_X_) No () Yes If yes, briefly describe:
D	Is a Variance necessary for your intended use? (<u>x</u>) No (<u></u>) Yes If yes, briefly describe:
E	Attach a Traffic Impact Study prepared by a professional transportation planner or transportation engineer, if the rezoning or proposed use will generate 100 or more peak hour vehicle trip ends using the trip generation factors for the most similar use as contained in the Institute of Transportation Engineers most recent edition of Trip Generation. The TIA must identify the number of net new external trips, pass-bay calculations, internal capture calculations, a.m. and p.m. peak hour trips and level of service on all adjacent roadway links with and without the project.
F	Responses addressing the required findings for granting a rezoning or change in Land Development Regulations as described below. Attach additional sheets as necessary.

FINDINGS REQUIRED FOR GRANTING A REZONING OR CHANGE IN LAND DEVELOPMENT REGULATIONS (Sec. 70-340, LDR page CD70:16)

It is the Applicant's responsibility to convince the Planning Board/LPA and City Council that approval of the proposed rezoning is justified. Specifically, the Applicant should provide in his/her application and presentation sufficient explanation and documentation to convince the reviewing bodies to find that:

- 1. The proposed rezoning is not contrary to Comprehensive Plan requirements.
 - This proposal Is not contrary to Comprehensive Plan requirements and is being made to bring the property into compliance with the City's future land use designation and is consistent with the property's current use for the last 30+ years. The property is zoned residential multi-family while it has been used as a medical office for the last 30+ years. the intent is to continue to use the property as a medical office. No changes to the property's use are expected.
- 2. The proposed use being applied for is specifically authorized under the zoning district in the Land Development Regulations.
 - We are applying for Central Business District zoning which is consistent with surrounding properties and consistent with the property's current use.
- 3. The proposed use will not have an adverse effect on the public interest.
 - The Property is currently used as a medical office and the plan is to continue to use the property in this capacity as it has been used for the last 30+ years.
- 4. The proposed use is appropriate for the location proposed, is reasonably compatible with adjacent land uses, and is not contrary or detrimental to urbanizing land use patterns.
 - The Property is located in the down-town are a of Okeechobee and there are many other small offices and other medical offices surrounding and adjacent to the property.
- 5. The proposed use will not adversely affect property values or living conditions, or be a deterrent to the improvement or development of adjacent property.
 - No changes are expected to the use of the property and the application is being made to have zoning be consistent with the property's historical and contributing use.

Findings required for rezoning or change in land development regulations (cont.)

6. The proposed use can be suitably buffered from surrounding uses, so as to reduce the impact of any nuisance or hazard to the neighborhood

The property is located in the down-town are of Okeechobee and is only open during normal working hours of approximately 8am - 5pm during weekdays. The plan is to continue this use. The property has operated in this capacity for 30+ years.

7. The proposed use will not create a density pattern that would overburden public facilities such as schools, streets, and utility services

No changes are expected to be made to the property and volume of business is not expected to change. We are open to the idea of joining the two parcels together, should the City find that to be beneficial.

- 8. The proposed use will not create traffic congestion, flooding or drainage problems, or otherwise affect public safety. The property's use is not expected to change, patient volume is not expected to substantially increase and the property's use is not expected to change.
- The proposed use has not been inordinately burdened by unnecessary restrictions.
 We intend to use the property as it has been used for the last 30+ years, as a simple primary care medical office.

The City staff will, in the Staff Report, address the request and evaluate it and the Applicant's submission in light of the above criteria and offer a recommendation for approval or denial.

(Rev 2/2019) Page 7 of 11



Best Value Healthcare Best Value Real Estate 407 St. Andrews Drive Belleair, FL 33756

1/30/2020

To whom it may concern,

We respectfully ask that the City consider this application for rezoning of a property that we own located at 204 SE Park St, Okeechobee, FL.

Parcel 1: 3-15-37-35-0010-01710-0020 (Practice)

Parcel 2: 3-15-37-35-0010-01710-0040 (vacant lot)

Best Value Healthcare and Best Value Real Estate purchased the practice and land from Stanley Sweda, MD in July/August 2019 (closing of the land took place on 8/23/19) as Dr. Sweda was permanently retiring from practicing medicine. We currently employ approximately 10 people at the practice and have plans to continue successful operations in the long term. Dr. Sweda had been operating a medical practice on the premises for at least 30 years (date of incorporation 10/23/1987) prior to purchase by Best Value. The property is currently zoned Residential Multi-family for reasons unknown. The property appears to have taken on the zoning of Residential Multi-Family in 1998 despite the practice being in operation since 1987. The Property Appraiser Building Description is "OFFICE MED." The property is surrounded and directly adjacent to "Central Business District" and Commercially zoned properties. There is no other residentially zoned property on the block in which the property is located. The Future Land Use map provided by the city has the property zoned "Commercial." Based on the surrounding properties as well as the circumstances above, we feel that the most appropriate zoning is "Central Business District."

The practice has been a fixture in the community and has served thousands of patients over the past 30+ years. We look forward to continuing our successful partnership with the City of Okeechobee and its surrounding communities.

Thank you for your consideration. Please feel free to reach out to me at any time for questions regarding this matter.

Sincerely,

Dillon Moore

Chief Financial Officer dmoore@bestvaluehealthcare.com 251-802-9996



Best Value Healthcare Best Value Real Estate 407 St. Andrews Drive Belleair, FL 33756


Current Zoning:





Future Land Use:





This Document Prepared By and Return to: Christopher J. Twohey, PA 844 SE Ocean Blvd. Suite A Stuart, Florida 34994

Parcel ID Number:

Warranty Deed

This Indenture, Made this 23rd day of August A.D., Stanley Sweda, M.D. (as to Parcel 1) and Gati Siekmann and Marcella Curcurito, as Personal Representatives of the Estate of Rennae Belsky Sweda, deceased (as to Parcel 2) of the County of Indian River . State of Florida , grantors, and Best Value Real Estate, LLC. a Florida limited liability company whose address is: 407 Saint Andrews Dr., Belleair, FL 33756 of the County of , grantee. Witnesseth that the GRANTORS, for and in consideration of the sum of TEN DOLLARS (\$10) and other good and valuable consideration to GRANTORS in hand paid by GRANTEE, the receipt whereof is hereby

acknowledged, have granted, bargained and sold to the said GRANTEE and GRANTEE'S heirs, successors and assigns forever, the following described land, situate, lying and being in the County of Okeechobee State of Florida to wit:

PARCEL 1: 3-15-37-35-0010-01710-0020

Beginning at the Northeast Corner of Lot 2, Block 171. TOWN OF OKEECHOBEE, according to the plat thereof recorded in Plat Book 5, page 5 of the Public Records of Okeechobee County, Florida, and run South along the

Continued on Attached and the grantors do hereby fully warrant the title to said land, and will defend the same against lawful claims of all persons

In Witness Whereof, the grantors have hereunto set their hands and seals the day and year first above written. Signed, sealed and delivered in our presence:

Printed Name: Gerard A. Scobie il Siekmann, Personal Representative Witness Sec. C-120, W Printed Name: Nelida Castro Curcurito, Personal Representative 1575 Indian River Blvd., Ste C-120, Vero Beach, FL Stanley Sweda, M.D. P.O. Address: 1575 Indian River Blvd., Sic. C-120, Vero Beach, FL 32960

State of

County of Markin
The foregoing instrument was acknowledged before me this 22 day of August . 2019 Gail Siekmann, Personal Representative and Marcella Curcurito, Personal Representative of Estate of Rennau Belsky Sweds, deceased on behalf of the estate

who are personally known to me or who have produced their Florida's driver

Printed Name: **Notary Public** My Commission Expires:

State of Florida County of Martin The foregoing instrument was acknowledged before me this 23rd day of August

Stanley Sweds, M.D. who is personally known to me or who has produced his Florida's driver license as it

Printed Name:

Notary Public

My Commission Expires: wreted by Coloptor Systems, Inc. 2014 (943) 743-5555 aut Farm FLWD-1

NELEJA CASTRO Commission # FF 980897 Expires April 10, 2020 nded Thru Troy Fain insurance 800-385-7019

sweds

NELEJA CASTRO

Commission # FF 980697 Expires April 10, 2020

Bonded Thru Troy Feln Insurance 800-385-7019

Warranty Deed - Page 2

Parcel ID Number:

East line of Lot 2, aforesaid a distance of 142.5 feet; thence West parallel to South Park Street to the intersection of the West line of Lot 3, Block 171 extended South; thence North along said extended West line a distance of 142.5 feet to the South boundary of South Park Street; thence East along the South boundary of South Park Street to the Point of Beginning. Said lands also described as follows: Lots 2 and 3, Block 171, TOWN OF OKEECHOBEE, according to plat thereof recorded in Plat Book 5, page 5, of the public records of Okeechobee County, Florida, also that part of North Curve Street and part of the former but now abandoned Florida East Coast Railroad right of way as shown on plat of First Addition to Town of Okecchobee, recorded in Plat Book 3, page 26, of the Public Records of St. Lucie County, Florida, lying South of and adjacent to said Lots 2 and 3, Block 171, Town of

PARCEL 2: 3-15-37-35-0010-01710-0040

Lot 4, Block 171, Town of Okeechobee, according to the plat thereof recorded in Plat Book 5, Page 5, Public Records of Public Records of Okeechobee County, Florida

SUBJECT TO:

1. Taxes for the year 2019, and all subsequent years;

- 2. Zoning restrictions, prohibitions and other requirements imposed by governmental authority; 3. Restrictions and matters appearing on the Plat or otherwise common to the subdivision; and
- 4. Public utility easements of record, if any.

The property herein conveyed DOES NOT constitute the HOMESTEAD property of the Grantors.

NOTE TO PROPERTY APPRAISER: THE ALLOCATION OF CONSIDERATION PAID FOR PARCEL 1 IS \$142,000.00 AND FOR PARCEL 2 IS \$28,000.00.

er Generated by O'Display Systems, Inc. 2019 (863) 763-5555 andform FLWES-6

City of Okeechobee 55 SE 3rd Avenue Okeechobee, FL 34974

Tele: 863-763-3372 Fax: 863-763-1686

LAND USE POWER OF ATTORNEY

Name of Property Owner(s): Best Value Real Estate, LLC (Rajankumar Naik, Registered Agent, Owner)
Mailing Address: 407 St Andrews Dr Belleaire, FL 33756
Home Telephone: 727-455-5416 Work: 727-455-5416 Cell: 727-455-5416
Property Address: 204 SE Park St Okeechobee, FL 34972
Parcel ID Number: 3-15-37-35-0010-01710-0020 3-15-37-35-0010-01710-0040
Name of Applicant: Dillon Moore
Home Telephone: 251-802-9996 Work: Cell: 251-802-9996
applicant stated above the full right and power of attorney to make application to the City of Okeechobee to change the land use of said property. This land use change may include rezoning of the property, the granting of special exception or variances, and appeals of decisions of the Planning Department. It is understood that conditions, limitations and restrictions may be place upon the use or operation of the property. Misstatements upon application or in any hearing may result in the termination of any special exception or variance and a proceeding to rezone the property to the original classification. This power of attorney may be terminated only by a written and notarized statement of such termination effective upon receipt by the Planning Department.
IN WITNESS WHEREOF THE UNDERSIGNED HAVE SET THEIR HAND AND SEALS THIS 17th DAY OF March 2020. WITNESS OWNER OWNER WITNESS
Before me the undersigned authority personally appeared the owner(s) named above who upon being duly sworn acknowledged before me that they are the owner(s) of the real property described above and that they executed the power of attorney for the purpose stated therein. Sworn and subscribed this 17 to day of March 2020. TONI M. SERVO MY COMMISSION # GG 357712 EXPIRES: November 21, 2023 Bonded Thru Notary Public Underwriters

Detail by Entity Name

Florida Limited Liability Company BEST VALUE REAL ESTATE, LLC

Filing Information

Document Number

L19000203171

FEI/EIN Number

84-2847424

Date Filed

08/14/2019

State

FL

Status

ACTIVE

Principal Address

407 SAINT ANDREWS DRIVE

BELLEAIR, FL 33756

Mailing Address

407 SAINT ANDREWS DRIVE

BELLEAIR, FL 33756

Registered Agent Name & Address

NAIK, RAJANKUMAR

407 SAINT ANDREWS DRIVE

BELLEAIR, FL 33756

Authorized Person(s) Detail

Name & Address

Title Manager

Naik, Rajankumar

407 SAINT ANDREWS DRIVE

BELLEAIR, FL 33756

Annual Reports

Report Year

Filed Date

2020

02/05/2020

Document Images

02/05/2020 -- ANNUAL REPORT

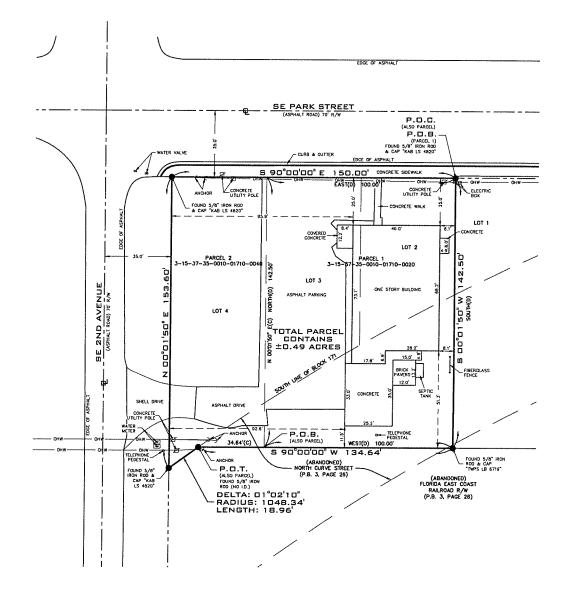
View image in PDF format

08/14/2019 -- Florida Limited Liability

View image in PDF format

Florida Department of State, Division of Corporations

BOUNDARY SURVEY PREPARED FOR BEST VALUE REAL ESTATE, LLC.



DESCRIPTION:

PARCEL 1:

CITY OF OKEECHOBEE BEGINNING AT THE NORTHEAST CORNER OF LOT 2, BLOCK 171, TOWN OF OKEECHOBEE, ACCORDING TO THE PLAT THEREOF RECORDED IN PLAT BOOK 5, PAGE 5, OF THE PUBLIC RECORDS OF OKEECHOBEE COUNTY, FLORIDA, AND RUN SOUTH ALONG THE EAST LINE OF LOT 2, AFORESAID A DISTANCE OF 142.5 FEET; THENCE WEST PARALLEL TO SOUTH PARK STREET TO THE INTERSECTION OF THE WEST LINE OF LOT 3, BLOCK 171 EXTENDED SOUTH; THENCE NORTH ALONG SAID EXTENDED WEST LINE A DISTANCE OF 142.5 FEET TO THE SOUTH
BOUNDARY OF SOUTH PARK STREET; THENCE EAST ALONG THE SOUTH BOUNDARY OF SOUTH PARK STREET TO THE
POINT OF BEGINNING. SAID LANDS ALSO DESCRIBED AS FOLLOWS: LOTS 2 AND 3, BLOCK 171, TOWN OF
OKEECHOBEE, ACCORDING TO PLAT THEREOF RECORDED IN PLAT BOOK 5, PAGE 5, OF THE PUBLIC RECORDS OF OKEECHOBEE COUNTY, FLORIDA, ALSO THAT PART OF NORTH CURVE STREET AND PART OF THE FORMER BUT NOW ABANDONED FLORIDA EAST COAST RAILROAD RIGHT OF WAY AS SHOWN ON PLAT OF FIRST ADDITION TO TOWN OF OKEECHOBEE, RECORDED IN PLAT BOOK 3, PAGE 26, OF THE PUBLIC RECORDS OF ST. LUCIE COUNTY, FLORIDA, LYING SOUTH OF AND ADJACENT TO SAID LOTS 2 AND 3, BLOCK 171, TOWN OF OKEECHOBEE AFORESAID.



SCALE IN FEET

MAP SCALE: 1 INCH = 30 FEET
INTENDED DISPLAY SCALE

PARCEL 2: LOT 4, BLOCK 171, TOWN OF OKEECHOBEE, ACCORDING TO THE PLAT THEREOF RECORDED IN PLAT BOOK 5, PAGE 5, OF THE PUBLIC RECORDS OF OKEECHOBEE COUNTY, FLORIDA:

ALSO THAT PART OF NORTH CURVE STREET AS SHOWN ON PLAT OF FIRST ADDITION TO TOWN OF OKEECHOBEE, RECORDED IN PLAT BOOK 3, PAGE 26, OF THE PUBLIC RECORDS OF ST. LUCIE COUNTY, FLORIDA, LYING SOUTH OF AND ADJACENT TO SAID LOT 4, BLOCK 171, TOWN OF OKEECHOBEE, ACCORDING TO THE PLAT THEREOF RECORDED IN PLAT BOOK 5, PAGE 5, OF THE PUBLIC RECORDS OF OKEECHOBEE COUNTY, FLORIDA, AND LYING NORTH OF THE

COMMENCE AT THE NORTHEAST CORNER OF LOT 2 OF SAID BLOCK 171; THENCE SOUTH 00'01'50" WEST, A DISTANCE OF 142.50 FEET; THENCE SOUTH 90'00'00" WEST, A DISTANCE OF 100.00 FEET TO THE SOUTHERLY EXTENTION OF THE EAST LINE OF SAID LOT 4 AND THE POINT OF BEGINNING; THENCE CONTINUE SOUTH 90'00'00" WEST, A DISTANCE OF 34.64 FEET TO THE POINT OF TERMINUS.

PROJECT SPECIFIC NOTES:

- 1) UNLESS SHOWN OTHERWISE, ALL DIMENSIONS ARE DEED(D) AND MEASURED(M).
- 2) SITE ADDRESS: 204 SE PARK STREET.
- 3) PARCEL ID: 3-15-37-35-0010-01710-0020 & 3-15-37-35-0010-01710-0040.
- 4) F.I.R.M. ZONE: "X", MAP NO. 12093C0480C, DATED 07/16/15.
- 5) THIS SURVEY IS NOT INTENDED TO DEPICT JURISDICTIÓNAL AREAS OR OTHER AREAS OF LOCAL CONCERN. 6) SURVEYOR WAS NOT PROVIDED WITH ANY TITLE INFORMATION FOR THIS PARCEL. SURVEYOR ASSUMES NO RESPONSIBILITY OR LIABILITY FOR THE ACCURACY OF EASEMENT DIMENSIONS SHOWN HEREON, THERE MAY BE OTHER EASEMENTS OR RESTRICTIONS THAT EFFECT THIS PARCEL.
- 7) THE SURVEY DEPICTED HERE IS NOT COVERED BY PROFESSIONAL LIABILITY INSURANCE. ADDITIONS OR DELETIONS TO SURVEY MAPS OR REPORTS BY OTHER THAN THE SIGNING PARTY OR PARTIES IS PROHIBITED WITHOUT WRITTEN CONSENT OF THE SIGNING PARTY OR PARTIES.
- 8) DATE OF LAST FIELD SURVEY: 02/20/2020.

PREPARED FOR THE EXCLUSIVE USE OF: BEST VALUE REAL ESTATE, LLC.

BOUNDARY SURVEY DESCRIPTION DWG. DATE DRAWING NUMBER: DRAWING NUMBER:	SHEET 1 OF 1	34	405	50	
	SCALE 1" = 30'	DRAWING NUMBER:			
BOUNDARY SURVEY 02/26/20 FILE WC DMN	DESCRIPTION	DWG. DATE	FB/PG	BY	CK
	BOUNDARY SURVEY	02/26/20	FILE	wc	DMN

Q-Set Iron Rod and Cap "KAB LS 4820" -Found CM Found Iron Rod (and Cap)
 Found Pipe (and Cap)
 ABBREVIATIONS

ABBREWATIONS

ReBossine: BMI-Bonchmark; C=Conterline; C=Colculated; CATV=Coble TV; CMI
Content BMI-Bonchmark; C=Conterline; C=Colculated; CATV=Coble TV; CMI
Content BMI-Bonchmark; C=Conterline; D=Dent; A=Delta or Central Indige; E=East,
EVY=Easterly; CPI=Edge at Provenent; ESVI=Easterly; CMI
Role Map; RND=Found; P=Iron Pipe; RR(C)=Iron Rolf (and ID Cop); India (A) (Margine)
RM=Courted; Mi-Mandanicle; NAPOTI; N_IV=Northerly; NX(O))—Relational Geodetic
Vertical (Datum) of 1929; NTS=Not to Scale; OHW=Derherd Wres; R=Property
Len; E=Pailty DE-Paint of Curvature; PCC=Parint of Compand Curvature; PCC=Permanent Control Paint; POB=Point of Beginning; POC=Point of Commencement;
NCC=Paint of Reverse Curvature; PCMS—Parint of Rodernoe Reference Monument; PIP=Soint
of Tangency; PU&D=Public Utility and Drainage; R=Rodius; R/W=Right-of-Way;
S-South; SIX-Southerfy; I=Congent; IELT=Rephone Splice or Swlich Box; West
WIY=Westerly; UTIL=Utility(ics);

S=Spot Elevation based on indicated Datum.

STANDARD NOTES:

1. No search of the public records for determination of ownership or restrictions affecting the lands shown was performed by the surveyor.

2. The survey depicted here is prepared exclusively for those parties noted.

3. No responsibility or liability is assumed by the surveyor for use by others not specifically named.

4. Not valid without the signature and embossed seal of Florida licensed surveyor and mapper #4820.

5. There are no visible above ground encroachments except as shown.

6. No attempt was made to locate underground improvements and/or encroachments (if any) as part this survey.

No accempt was made to locate analogousling improvements and/or encodements (ii sig) as this survey.
 This survey was prepared in accordance with and conforms to the standards of practice for professional surveyors and moppers as outlined in Chapter 5J-17, Florida Administrative Code.

TRADEWINDS SURVEYING SERVICES. LLC.

200 S.W. 3rd Avenue Okeechobee, FL. 34974 Tel: (863) 763-2887 Fax: (863) 763-4342



David M. Narro (PSM 6024)

PARCEL NUMBER	OWNER	ADDRESS 1	ADDRESS 2	CITY	ST	ZIP
3-15-37-35-0010-01530-0070	PMA OKEECHOBEE REALTY LLC	481 SW PORT ST LUCIE BLVD		PORT ST LUCIE	FL	349532000
3-15-37-35-0010-01530-0100	PEKING MGMT LLC	180 NW 3RD AVE STE A		OKEECHOBEE	FL	349724118
3-15-37-35-0010-01530-0110	CONLON DAVID M & ROSE M	100 SW 15TH ST		OKEECHOBEE	FL	349745256
3-15-37-35-0010-01540-0010	SPIRIT CV OKEECHOBEE FL LLC	%CVS #3237-01/OCC EXP DEPT	1 CVS DRIVE	WOONSOCKET	RI	28956146
3-15-37-35-0010-01700-0010	DANIEL DAVID R III	548 NW 50TH DR		OKEECHOBEE	FL	34972
3-15-37-35-0010-01700-0070	UNITED TELEPHONE COMPANY OF FL	EMBARQ CORP ATTN: PROPERTY TAX	P O BOX 2599	OLATHE	KS	66063
3-15-37-35-0010-01700-0080	BE A MAN BUY LAND LLC	4260 SE FEDERAL HWY		STUART	FL	349974937
3-15-37-35-0010-01710-0010	VISITING NURSE ASSOCIATION OF	FLORIDA INC	2400 SE MONTEREY ROAD #300	STUART	FL	34996
3-15-37-35-0010-01710-0050	VISITING NURSE ASSOCIATION OF	FLORIDA INC	2400 SE MONTEREY RD STE 300	STUART	FL	349960000
3-15-37-35-0010-01710-0080	CITY OF OKEECHOBEE	55 SE 3RD AVENUE		OKEECHOBEE	FL	349742903
3-15-37-35-0010-01720-0010	PATEL J D & PATEL N TRUSTEE	201 S PARROTT AVE		OKEECHOBEE	FL	349744338
3-21-37-35-0020-02050-0010	ANITA'S RENTAL PROPERTIES INC	701 NE 3RD ST		OKEECHOBEE	FL	349724576
3-21-37-35-0020-02050-0020	MILES MICHAEL L & GLORIA J	2382 SW 2ND CT		OKEECHOBEE	FL	349743935
3-21-37-35-0020-02050-0030	HANCOCK SAMMY & HANCOCK TY	990 SE 23RD ST		OKEECHOBEE	FL	349745392
3-21-37-35-0020-02050-0040	ROSSI CHRIS	204 SE 2ND ST		OKEECHOBEE	FL	34974
3-21-37-35-0020-02050-0050	LKMS LLC	P OX 625		OKEECHOBEE	FL	34973
3-21-37-35-0020-02530-0020	AMERICAN LEGION POST 64	501 SE 2ND STREET		OKEECHOBEE	FL	349740000
3-15-37-35-0010-01690-0130	CITY OF OKEECHOBEE	55 SE 3RD AVENUE		OKEECHOBEE	FL	349742903
3-15-37-35-0010-01690-0130	CITY OF OKEECHOBEE	55 SE 3RD AVENUE		OKEECHOBEE	FL	349742903

OKEECHOBEE COUNTY PROPERTY APPRAISER'S OFFICE

THIS MAP HAS BEEN COMPLED FROM THE MOST AUTHENTIC WFGRAMATON AVAL ABLE AND THE OKEECHOBEE COUNTY PROPERTY APPRAISER? OF FIG. DOCES NOT AS SUME RESPONSIBILITY FOR ERRORS OR OMMISSONS CONTANED HEREFOR

Petition No. 20-002-R

Affidavit Attesting to the Completeness and Accuracy of the List of Surrounding Property Owners

knowledge and belief, the attached list constitutes the complete and	• •	,
addresses, and parcel identification numbers of all parcels and tracts with		• • •
intervening streets, alleys, or waterways, of the perimeter of the lands wh		
but held under the same ownership as, the lands subject to the applicatio		
list constituting a portion of that application. This affidavit is made based		
Property Appraiser of Okeechobee County as of February 10	•	•
Assertions made to me by members of that Office that the information		
/ 		
information available to that office. I therefore attest to this/	da	y of
March, 2020.		
	7/1	~ /2 ·
7112/00		7/2020
Signature of Applicant	Date	
Dilion Moore		
Name of Applicant (printed or typed)		
State of Florida		
County of Okeechobee		
Sworn to and subscribed before me this 17th day of March		<u>∂0∂0 .</u> Personally
known to meor produced		as identification and
did not take an oath.		
		TONI M. SERVO
Hir My Sen	Seal:	MY COMMISSION # GG 357712
Notary Public, State of Florida		EXPIRES: November 21, 2023 Bonded Thru Notary Public Underwriter

Okeechobee County Property Appraiser

Mickey L. Bandi

Parcel: << 3-15-37-35-0010-01710-0020 >>>



2019 Certified Values

updated: 3/5/2020

② 2019	O 2018	SECOND CONTRACTOR OF THE PROPERTY OF THE PROPE	O 2015	2014	Sales
+	Service Control				
_	//	SI	E PARK ST	the distance of	
	μ .	,	1	4	
		 			
			1 4	a : :	.
		1			
	\ .				
.	\ 4		(E,F)	Fig.	A ALCENIA
SE 2ND AVE	2				
SE 24	4				le -
				•	
	iii).				
	الملا				
	197				
		u d i i	i pi		44.
	4		4	4.	
	A second		A	i Nere	
	l p	Aug		# 1	Ĩ
					Į.
	48 .9	الأبيط	4 4	H.	
			1 2	4.4	
	. F t,				· A
	ël a			4	
***		1 to			
				*	
	153				
		 ,	17.7	100	MANY.
•					
			•	- - 1	
				Å.	
		μ_i	U se ya		1118 :
,					FML
	F				154

Owner & P	roperty Info	Result: 1	of 2
Owner	BEST VALUE REAL ES 407 SAINT ANDREWS I BELLEAIR, FL 33756193	DR .	
Site	204 SE PARK ST, OKEE	CHOBEE	
Description*	CITY OF OKEECHOBEE ENORTHEAST CORNER OF TOWN OF OKEECHOBEE PLAT THEREOF RECORDED FOR THE PUBLIC OKEECHOBEE COUNTY, SOUTH ALONG THE EAST AFORESAID A DISTANCE WEST PARALLEL TO SOUTHE INTERSECTION OF 13, BLOCK 171 EXTENDED NORTH ALONG SAID EXTED DISTANCE OF 142.5 FEET BOUNDARY OF SOUTH PLAST ALONG THE SOUTH PLASTREET AND PART OF THE ABANDONED FLORIDA ERIGHT OF WAY AS SHOW ADDITION TO TOWN OF CRECORDED IN PLAT BOO PUBLIC RECORDS OF ST FLORIDA, LYING SOUTH OF SAID LOTS 2 AND 3, BLOCK OKEECHOBEE AFORESA	F LOT 2, BLOC, ACCORDING, ACCORDING, ACCORDING RECORDS OF FLORIDA, AND T LINE OF 142.5 FEE JTH PARK STREET; TO THE SOUTH; THEIDED WEST TO THE SOUTH; THEIDED WEST TO THE SOUTH; TO THE SOUTH OF BEGIN RIBED AS FOLDINT OF BEGIN RIBED AS FOLDING TO PLAT TO FLORE OF NORTH HE FORMER BILL	K 171, TO THE DOK 5, RUN 2, THENCE EET TO E OF LOT NCE LINE A THENCE OF SOUT NING. LOWS: THEREOF OUNTY, CURVE UT NOW AILROAD FIRST OF THE TY, CENT TO
Area	0.325 AC	S/T/R	15-37-3
Use Code**	PROFESS SV (001900)	Tou District	50

^{**}The <u>Use Code</u> is a Dept. of Revenue code. Please contact Okeechobee County Planning & Development at 863-763-5548 for zoning info.

Property & Assessment Values						
2018 Cer	tified Values	2019 Certified Values				
Mkt Land (1)	\$70,470	Mkt Land (1)	\$70,470			
Ag Land (0)	\$0	Ag Land (0)	\$0			
Building (1)	\$191,992	Building (1)	\$194,278			
XFOB (3)	\$3,503	XFOB (3)	\$3,847			
Just	\$265,965	Just	\$268,595			
Class	\$0	Class	\$0			
Appraised	\$265,965	Appraised	\$268,595			
SOH Cap [?]	\$0	SOH Cap [?]	\$0			
Assessed	\$265,965	Assessed	\$268,595			
Exempt	\$0	Exempt	\$0			
According to the second	county:\$265,965	Bengabahangan Benchiman Andrews of Ballin and State (Constitution of Angelogical Constitution (Constitution of Angelogical Constitution of Angelogical Constitution (Constitution of Angelogical Constitution of Angelogical Constitution of Angelogical Constitution (Constitution of Angelogical Constitution of Angelogical Constitution of Angelogical Constitution of Angelogical Constitution (Constitution of Angelogical Constitution of Angelogical Constitution of Angelogical Constitution (Constitution of Angelogical Constitution of Angelogical Constitution of Angelogical Constitution (Constitution of Angelogical Constitution of Angelogical Constitution of Angelogical Constitution of Angelogical Constitution (Constitution of Angelogical Constitution of Angelogical Constitution of Angelogical Constitution (Constitution of Angelogical Constitution of Angelogica Constitution of Angelogical Constitution of Angelogical Consti	county:\$268,595			
Total	city:\$265,965	Total	city:\$268,595			
Taxable	other:\$265,965	Taxable	other:\$268,595			
	school:\$265,965		school:\$268,595			

Note: Property ownership changes can cause the Assessed value of the property to reset to full Market value, which could result in higher property taxes.

Okeechobee County Property Appraiser Mickey L. Bandi

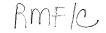
Parcel: << 3-15-37-35-0010-01710-0040 >>

		-postada.				
Owner & Property Info						
Owner	BEST VALUE REAL ES 407 SAINT ANDREWS D BELLEAIR, FL 33756193	R				
Site	SE PARK ST, OKEECHO	SE PARK ST, OKEECHOBEE				
Description*	CITY OF OKEECHOBEE (PLAT BOOK 1 PAGE 10 & PLAT BOOK 5 PAGE 5) LOT 4 BLOCK 171					
Area	0.175 AC	S/T/R	15-37-35			
Use Code**	VACANT COM (001000)	Tax District	50			
*The Description phase is not to be used as the Level Description for this person						

*The <u>Description</u> above is not to be used as the Legal Description for this parcel in any legal transaction.
**The <u>Use Code</u> is a Dept. of Revenue code. Please contact Okeechobee County Planning & Development at 863-763-5548 for zoning info.

Property & Assessment Values							
2018 Cer	tified Values	2019 Certified Values					
Mkt Land (1)	\$28,836	Mkt Land (1)	\$28,836				
Ag Land (0)	\$0	Ag Land (0)	\$0				
Building (0)	\$0	Building (0)	\$0				
XFOB (0)	\$0	XFOB (0)	\$0				
Just	\$28,836	Just	\$28,836				
Class	\$0	Class	\$0				
Appraised	\$28,836	Appraised	\$28,836				
SOH Cap [?]	\$0	SOH Cap [?]	\$0				
Assessed	\$28,836	Assessed	\$28,836				
Exempt	\$0	Exempt	\$0				
Total Taxable	county:\$28,836 city:\$28,836 other:\$28,836 school:\$28,836		county:\$28,836 city:\$28,836 other:\$28,836 school:\$28,836				

Note: Property ownership changes can cause the Assessed value of the property to reset to full Market value, which could result in higher property taxes.



2019 Certified Values updated: 3/5/2020

Aerial Vi		Pictometery	Google	
ma,	p = 200	_~	P. 1	r .



Sales History						
Sale Date	Sale Price	Book/Page	Deed	V/I	Quality (Codes)	RCode
8/23/2019	\$170,000	829/1950	WD	V	U	19
2/26/1996	\$5,000	375/1078	WD	V	U	03
6/19/1979	\$0	229/1233	PR	V	U	03
12/1/1965	\$0	101/0765	WD	V	U	03

▼ Building Characteristics							
Bldg Sketch	Bldg Item	Bldg Desc*	Year Bit	Base SF	Actual SF	Bldg Value	
NONE							

Extra Features & Out Buildings (Codes)								
Code	Desc	Year Blt	Value	Units	Dims	Condition (% Good)		
NONE								

▼ Land Breakdown							
Land Code Desc Units Adjustments Eff Rate Land							
067EP2	SE PARK ST (MKT)	50.000 FF - (0.175 AC)	1.00/1.00 1.00/0.80	\$577	\$28,836		



Staff Report Rezoning Request

Prepared for: The City of Okeechobee

Applicant: Dillon Moore, CFO

Best Value Healthcare

Address: 204 SE Park Street

Petition No.: 20-002-R



General Information

Applicant Owner	Dillon Moore, CFO Best Value Real Estate LLC
Applicant Address	407 Saint Andrews Drive Belleair FL 33756
Applicant Email Address	dmoore@bestvaluehealthcare.com
Site Address	204 SE Park Street
Parcel Identification	3-15-37-35-0010-01710-0020 (Practice) 3-15-37-35-0010-01710-0040 (Adjoining vacant lot)
Contact Person	Dillon Moore, Chief Financial Officer
Contact Phone Number	251.802.9996
Contact Email Address	dmoore@bestvaluehealthcare.com
Contact Linaii Address	difficult & Destvalue fleatificate. Com

For the legal description of the project or other information regarding this application, please refer to the application submittal package which is available by request at City Hall and is posted on the City's website prior to the advertised public meeting at https://www.cityofokeechobee.com/agendas.html.

Request

The matter before the Local Planning Agency and City Council is an application to rezone a 0.5 acre parcel located at 204 SE Park Street consisting of a medical office and the adjacent vacant property. The Applicant is requesting to rezone from Residential Multiple Family to Central Business District, to continue operations of a medical practice. The subject property is designated Commercial on the Future Land Use Map.

The Applicant/Owner Best Value Healthcare and Best Value Real Estate purchased the medical practice and land from Stanley Sweda, MD in July/August 2019 as Dr. Sweda was permanently retiring from practicing medicine. They currently employ approximately 10 people at the practice and have plans to continue successful operations in the long term. Dr. Sweda had been operating a medical practice on the premises for at least 30 years (date of incorporation 10/23/1987) prior to purchase by Best Value.

The current and proposed Future Land Use designations, zoning, existing use, and acreage of the subject property and surrounding properties are shown in the following tables and on the maps.



Future Land Use, Zoning and Existing Use

	Existing	Proposed
Future Land Use	Commercial	Commercial
Zoning	Residential Multi-Family	Central Business District
Use of Property	Medical Office	Medical Office
Acreage	0.5 acre	0.5 acre

Future Land Use, Zoning, and Existing Uses on Surrounding Properties

North	Future Land Use	Public Facilities
	Zoning	Public Facilities
	Existing Use	Park
East	Future Land Use	Commercial
	Zoning	Central Business District
	Existing Use	Business (Visiting Nurse Association)
South	Future Land Use	Commercial
	Zoning	Commercial Professional Office
	Existing Use	Assisted Living Facility
West	Future Land Use	Commercial
	Zoning	Central Business District and Light Commercial
	Existing Use	Business (Retail Strip Center)

Analysis

Section 70-340 of the Land Development Regulations requires that the reviewing body find that an application for rezoning meets each of the following conditions. The Applicant has provided brief comments to each of the required findings. These are repeated below in Times Roman typeface exactly as provided by the Applicant. Staff has made no attempt to correct typos, grammar, or clarify the Applicant's comments. Staff comments are shown in this Arial typeface.

1. The proposed rezoning is not contrary to Comprehensive Plan requirements.

Applicant Comment: "This proposal is not contrary to Comprehensive Plan requirements and is being made to bring the property into compliance with the City's future land use designation and is consistent with the property's current use for the last 30+ years. The property is zoned residential multi-family while it has been used as a medical office for the last 30+ years. The intent is to continue to use the property as a medical office. No changes to the property's use are expected."



<u>Staff Comment:</u> The current zoning of residential multifamily is not appropriate for the commercial future land use designation. However, policy 2.1(d) of the future land use (FLU) element specifically lists the CBD zoning district as appropriate in the commercial future land use category.

FLU Policy 2.2 states that the City will continue to protect the use and value of private property from adverse impacts of incompatible land uses, activities and hazards. Additionally, FLU Objective 12 states that the City of Okeechobee shall encourage compatibility with adjacent uses, and curtailment of uses inconsistent with the character and land uses of surrounding areas and shall discourage urban sprawl. For the reasons stated in the comments below, we agree that the Applicant's requested map change is consistent with FLU Policy 2.2, FLU Objective 12 and all other requirements of the Comprehensive Plan.

2. The proposed use being applied for is specifically authorized under the zoning district in the Land Development Regulations."

<u>Applicant Comment:</u> "We are applying for Central Business District zoning which is consistent with surrounding properties and consistent with the property's current use."

<u>Staff Comment:</u> Section 90-312 specifically lists medical office as a permitted use within the CBD zoning district.

3. The proposed use will not have an adverse effect on the public interest.

<u>Applicant Comment:</u> "The Property is currently used as a medical office and the plan is to continue to use the property in this capacity as it has been used for the last 30+ years."

<u>Staff Comment:</u> The proposed use has been providing medical services to the community for many years and does not have an adverse impact on the public interest.

4. The proposed use is appropriate for the location proposed, is reasonably compatible with adjacent land uses, and is not contrary or detrimental to urbanizing land use patterns.

<u>Applicant Comment:</u> "The Property is located in the down-town area of Okeechobee and there are many other small offices and other medical offices surrounding and adjacent to the property."

<u>Staff Comment:</u> The subject property is separated one block from SR 70 by municipal park area, and is within the business area of downtown Okeechobee. A health care facility lies to the east, an assisted living facility to the south, and retail to the west. Except for the public facility zoning of the park, the property is surrounded by commercial zoning.

5. The proposed use will not adversely affect property values or living conditions, or be a deterrent to the improvement or development of adjacent property.

<u>Applicant Comment:</u> "No changes are expected to the use of the property and the application is being made to have zoning be consistent with the property's historical and contributing use."

<u>Staff Comment:</u> The property has been used as a medical office for many years and the applicant has stated their intent to continue that use. No adverse effects are expected.



6. The proposed use can be suitably buffered from surrounding uses, so as to reduce the impact of any nuisance or hazard to the neighborhood.

<u>Applicant Comment:</u> "The property is located in the down-town are of Okeechobee and is only open during normal working hours of approximately 8am - 5pm during weekdays. The plan is to continue this use. The property has operated in this capacity for 30+ years."

<u>Staff Comment:</u> The medical office use should not cause any nuisances or hazards that would require buffering from the adjacent land uses. The adjacent land uses are compatible, and the applicant has not proposed any major site improvements at this time that would require additional buffering.

7. The proposed use will not create a density pattern that would overburden public facilities such as schools, streets, and utility services.

<u>Applicant Comment:</u> "No changes are expected to be made to the property and volume of business is not expected to change. We are open to the idea of joining the two parcels together, should the City find that to be beneficial."

<u>Staff Comment:</u> The Applicant is not proposing any changes in the current use that would increase demand for public facilities.

8. The proposed use will not create traffic congestion, flooding or drainage problems, or otherwise affect public safety.

<u>Applicant Comment:</u> "The property's use is not expected to change, patient volume is not expected to substantially increase and the property's use is not expected to change."

<u>Staff Comment:</u> The Applicant is not proposing any changes in the current use that would affect public safety.

9. The proposed use has not been inordinately burdened by unnecessary restrictions.

<u>Applicant Comment:</u> "We intend to use the property as it has been used for the last 30+ years, as a simple primary care medical office"

<u>Staff Comment:</u> The proposed use has not been inordinately burdened by unnecessary restrictions.



Recommendation

Based on the foregoing analysis, we find the requested rezoning to Central Business District to be consistent with the City's Comprehensive Plan, reasonably compatible with adjacent uses, and consistent with the urbanizing pattern of the area. Therefore, we recommend *Approval* of the Applicant's rezoning request.

Submitted by:

Ben Smith, AICP

Sr. Planner

April 9, 2020

Planning Board Public Hearing: May 21, 2020

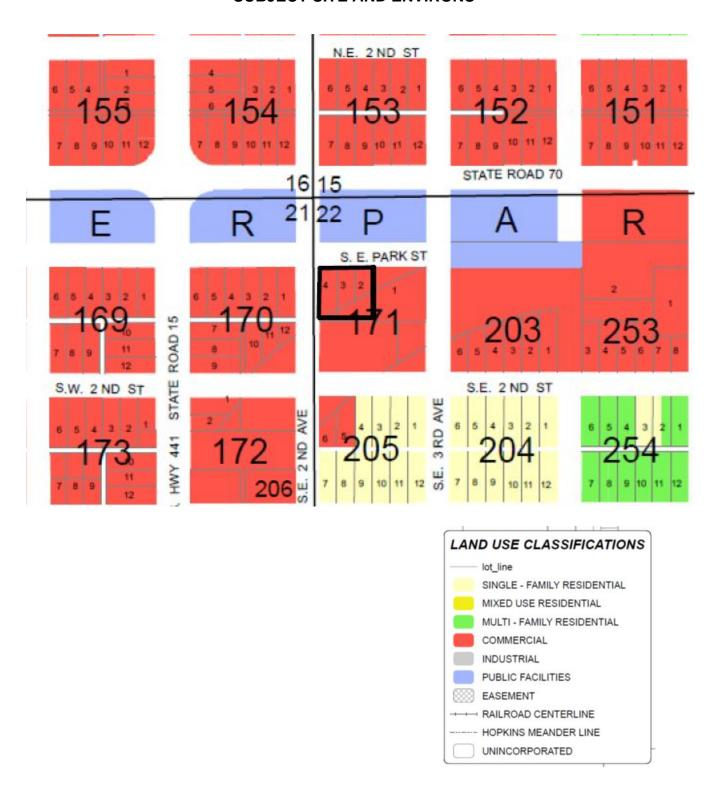
City Council Public Hearing: (tentative) June 16, 2020 and July 7, 2020

Attachments: Future Land Use, Subject Site & Environs

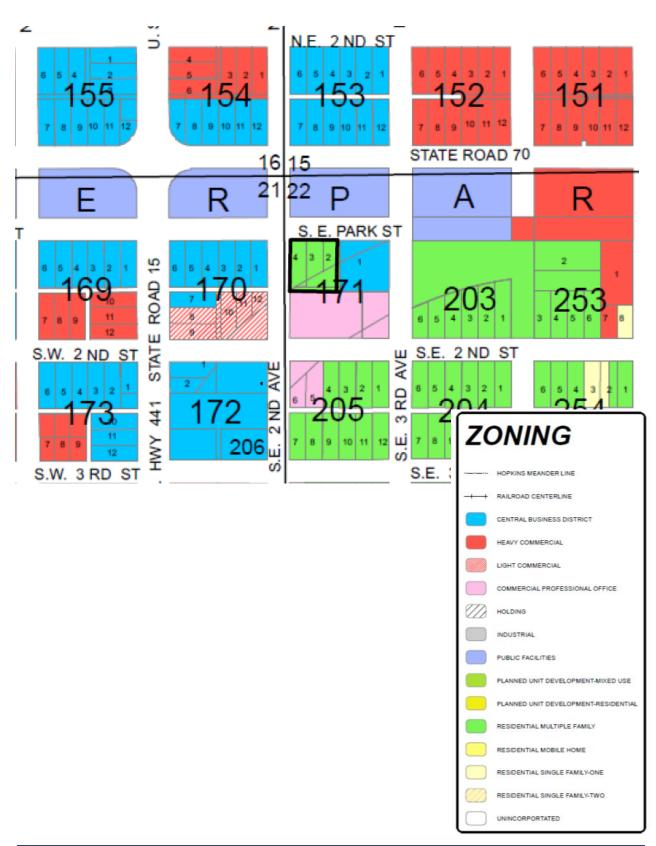
Zoning, Subject Site & Environs Aerial, Subject Site & Environs



FUTURE LAND USE SUBJECT SITE AND ENVIRONS



ZONING SUBJECT SITE AND ENVIRONS



AERIAL SUBJECT SITE AND ENVIRONS





CITY OF OKEECHOBEE

(863) 763-3372 Ext. 9812 FAX (863) 763-1686 EMAIL: rbrock@cityofokeechobee.com

CITY COUNCIL AGENDA ITEM REQUEST FORM

PLEASE SUBMIT COMPLETED FORM TO:

CITY ADMINISTRATOR
55 SE 3RD AVENUE, ROOM 201
OKEECHOBEE, FLORIDA 34974

ATTN: Robin Brock, Executive Assistant

NAME: Okeechobee Main Street Arts & Cultural Alliance

ADDRESS: 55 S. Parrott Avenue, Okeechobee, Florida 34974

TELEPHONE: 863-357-6246 Email: art@okeechobeemainstreet.org

MEETING: REGULAR ✓ SPECIAL □ WORKSHOP□ DATE: July 7, 2020

Please state the item you wish to have placed on the agenda: "Future Home Of" Signs for the Cattle Drive Sculpture Project in Park #5

Please state what department(s) you have worked with: Marcos Montes, City Administrator

Please state desired action by the City Council:

Approve Okeechobee Main Street to install two (2) 4' x 8' signs in Park # 5 for the Cattle Drive Sculpture Project for approximately one (1) year and waive any applicable sign permit fees.

Please summarize pertinent information concerning your request and attach applicable documents:

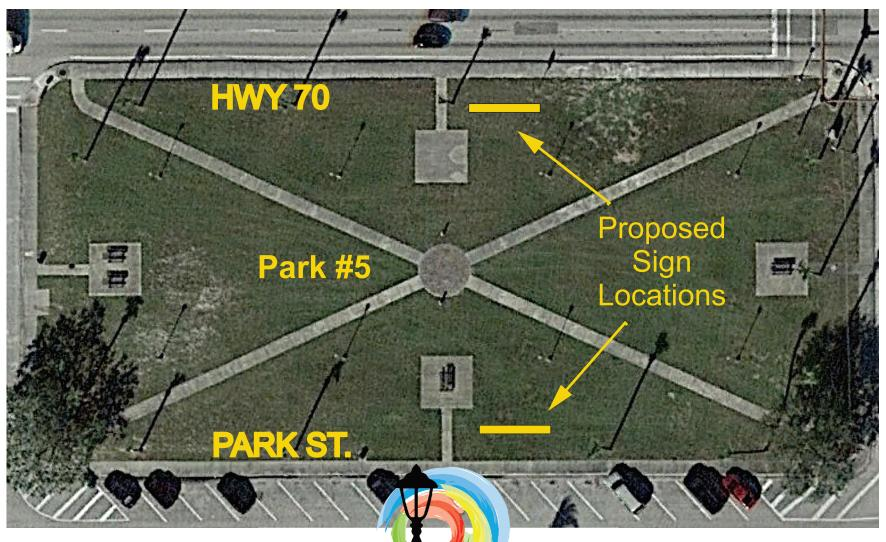
Okeechobee Main Street Arts & Cultural Alliance's Cattle Drive Project is in progress with the goal for installation in 2021. We would like to place "Future Home Of" Signs in Park # 5 so the community is aware where the sculpture will be and to show that the project continues to move forward. There would be two (2) 4'x 8' professionally

printed signs. One sign will face Hwy. 70 and the other towards Park Street. The signs
will be constructed to withstand the elements and aesthetically pleasing to the Park
landscape. Sign conceptual layout, construction material and location in Park #5 are
included on the attached documents.

If a presentation is to be made, please limit the time to ten minutes unless otherwise	
approved by the Mayor.	

GIGNED DV	DATE I 10 2020
SIGNED BY:	DATE: June 18, 2020

FUTURE HOME OF CATTLE DRIVE PROJECT SIGN LOCATIONS



Sign installation will be coordinated with Okeechobee City staff.

Okeechobee Main Street

Arts Culture Alliance
OF OKEECHOBEE COUNTY





To:

Marcos Montes De Oca

From:

David Allen

Date:

06/17/2020

Re:

Request to rescind previous surplus item

The Public Works Department is requesting to rescind a previous agenda item declaring Engine 5 as surplus and donating it to the volunteer fire department in the panhandle. (Council Meeting Apr. 16, 2019)

We would like to have Engine 5 a 1980 GMC transferred to the Public Works Department to replace the T-2 a Water Truck to be sold on Govedeals.

ENGINE 5

DONATION/DISPOSAL REQUEST TO COUNCIL & MISC.



CITY OF OKEECHOBEE 55 SE THIRD AVENUE OKEECHOBEE, FL 34974

Phone: (863)763-3372 www.cityofokeechobee.com Okeechobee City Council
Mayor Dowling R. Watford, Jr.
Wes Abney
Monica Clark
Bob Jarriel
Bobby Keefe

MEMORANDUM

TO:

Mayor Watford and City Council

FROM:

Marcos Montes De Oca, P.E., City Administrator

Re:

April 16, 2019 Additional Agenda Item

Donation of Fire Engine 5

DATE:


April 16, 2019

Please add the following item to the April 16, 2019 City Council Regular Meeting:

VIII. NEW BUSINESS

G. Donation of Fire Engine 5 to St. James-Lanark Volunteer Fire Department – Fire Chief and City Administrator (Exhibit 7)

CITY OF OKEECHOBEE FIRE DEPARTMENT



To:

Mayor Watford/Council Members

From:

Chief Smith

Date:

16 April 2019

Re:

Donation of Fire Truck

The public works department recently included our surplus fire truck (Engine 5) as part of a group approved by council to be placed on the Gov.org auction site. I became aware of a need for fire trucks and equipment in counties/communities located in the panhandle that suffered losses during the last hurricane. While attending a Treasure Coast Fire Chief's Meeting, one of the members advised us of this need and that his department had sent a surplus engine/pumper to one of these communities recently. He requested our participation if possible. I felt our Engine 5 would serve perfect for this need. The vetting for a volunteer department was assisted by a regional contact through one of our mutual fire equipment sales companies. The regional contact located a volunteer department in Franklin County that suffered hurricane damages. I have contacted this volunteer fire department and feel their community can benefit from this donation.

The fire department requests approval from the city council for the donation of Engine 5 to St. James-Lanark Village Volunteer Fire Department in Franklin County Florida.

Respectfully,

Herby Smith
Fire Chief/Marshal

Fire Apparatus Inspection Form

Asset ID: # 01908	Inventory ID: #56	Fair Market Value: 5,000.00
Short Description: Year 1980 Manu	facturer GMC	Model ALERT 2TM
VIN: T 1 7 D G	A V 6 0 7 8 0 0	Title Restriction: DY DN
Mileage/Odometer:	Odometer Accurate	JY UN: Best quess
Long Description:		
This Apparatus is a: Pumper	r □ Ladder □ Tanker □ Rescue □ Haz	zMat □ Crash □ Other
☐ Starts ☐ Starts with a Boos	st & 🗹 Runs 🔲 Does Not Run:	
Engine: Manufacture: Det	roi+82√Size: 8 L, V Gas	Diesel Hours: UNKNOWN
	Levery <u>365</u> Days Hours	
Engine Condition:	s operable	☐ Is Unknown Condition
1	ible Turbo repairs but still runs	
Transmission: Manufacture:	Allison MF613D D'Automatic D Manu	al Speed Hours
	☐ Is operable ☐ Needs repair	
	Seems to function well	
	Nov. 2018 Maintenance Records:	
	R CERTIFICATIONS ARE REQUIRED	
Ladder: Manufacture.	<u> </u>	Serial #
	<u> </u>	Serial #
Length		
Length	Last Tested_/_/_	☐ No Certification-Expired//
LengthLadder Certification Pump: Manufacture: Ha	Last Tested/_/_ Yes-Certification Expires//[No Certification-Expired/_/_ Serial #_ <u>47343</u>
LengthLadder Certification Pump: Manufacture: ☐ △ Operable: ☑ Yes □	Last Tested_/_/_ ■ Yes-Certification Expires/_/_ [Model @SF-100-3	No Certification-Expired/_/_ Serial #_ <u>473 4 3</u> Last Tested_1_12016 (?)
LengthLadder Certification Pump: Manufacture: ☐ ☐ ☐ ☐ ☐ Yes ☐ Pump Certification Additional Equip: ☐ Tank Si	Last Tested / / Yes-Certification Expires / / Model @SF-100-3 No Hours UNICNOMI GPM / 000 Yes-Certification Expires / / ze: 750 Gallons Fiberglass Poly	No Certification-Expired/_/ Serial #_\(\frac{473\frac{3}{3}}{\ldots}\) Last Tested/_/20/6 (?) No Certification-Expired/_/ Metal, \(\begin{align*} \text{Hose} (Gauge & Feet 300) \end{align*}
LengthLadder Certification Pump: Manufacture: ☐ ☐ ☐ ☐ ☐ Yes ☐ Pump Certification Additional Equip: ☐ Tank Si	Last Tested / / Yes-Certification Expires / / Model @SF-100-3 No Hours UNICNOMI GPM / 000 Yes-Certification Expires / / ze: 750 Gallons Fiberglass Poly	No Certification-Expired/_/_ Serial #_ <u>473 43</u> Last Tested_/_/_20/6 (?) No Certification-Expired/_/ Metal, \(\bar{\text{Hose}} \) (Gauge \(\text{Feet 300} \)
LengthLadder Certification Pump: Manufacture: Haw Operable: Yes Dump Certification Additional Equip: Tank Si # Of Intakes Dump Certification	Last Tested / /	No Certification-Expired/
LengthLadder Certification Pump: Manufacture:	Last Tested / /	No Certification-Expired/
Length	Last Tested / / Yes-Certification Expires / / Model ASF-100-3 No Hours UNICNOMI GPM /,000 Yes-Certification Expires / / ze: 750 Gallons Fiberglass Poly Location/Size X X Location/Size I X X Fair Poor Low # Flat # Generators, Loose Equipment): X Flat Generators Loose Equipment X Flat Generators Loose Equipment	No Certification-Expired/
Length	Last Tested / / Yes-Certification Expires / / Model ASF-100-3 No Hours UNICNOMI GPM /,000 Yes-Certification Expires / / ze: 750 Gallons Fiberglass Poly Location/Size X X Location/Size I X X Fair Poor Low # Flat # Generators, Loose Equipment): X Flat Generators Loose Equipment X Flat Generators Loose Equipment	No Certification-Expired/
Length	Last Tested / Yes-Certification Expires / Model ASF-100-3 No Hours Nicholds GPM ,000 Yes-Certification Expires / Ze: 750 Gallons Fiberglass Poly Location/Size X X X Location/Size X X X Location/Size I X X Fair Poor Low # Flat # Generators, Loose Equipment): I Generators, Loose Equipment): Generators, Loose Equipment): Generators, Body Windows	No Certification-Expired/
Length	Last Tested / Yes-Certification Expires / Model ASF-100-3 No Hours Nicholan GPM ,000 Yes-Certification Expires / Zee: 750 Gallons Fiberglass Poly Location/Size X A Location/Size X X Location/Size Flat # Generators, Loose Equipment): A Generators, Loose Equipment): A Generators Size Liout's with Saitches	No Certification-Expired/
Length Ladder Certification Pump: Manufacture: How Operable: Yes Pump Certification Additional Equip: Tank Si # Of Intakes # Of Discharges Tire Condition: Good Additional Features (Lights, Conditional Features) Mont for Booster Moseles & Festers Exterior: Color White Chassis Minor Dents Scratches	Last Tested / Yes-Certification Expires / Model ASF-100-3 No Hours Nicholds GPM ,000 Yes-Certification Expires / Ze: 750 Gallons Fiberglass Poly Location/Size X X X Location/Size X X X Location/Size I X X Fair Poor Low # Flat # Generators, Loose Equipment): I Generators, Loose Equipment): Generators, Loose Equipment): Generators, Body Windows	No Certification-Expired/
Length Ladder Certification Pump: Manufacture: How Operable: Yes Pump Certification Additional Equip: Tank Si # Of Intakes # Of Discharges Tire Condition: Good Additional Features (Lights, Conditional Features) Exterior: Color White Chassis Minor Dents Scratches Decals: None Have b Interior: Color Faded	Last Tested / Yes-Certification Expires / Model ASF-100-3 No Hours Michold GPM ,000 Yes-Certification Expires / Ze: 750 Gallons Fiberglass Poly Location/Size X X X Location/Size Flat # Generators, Loose Equipment): Plat # Generators, Loose Equipment): Plat # Generators, Loose Equipment): Plat # Generators Body Windows Dings Damage To: Computation door Deen sprayed Have been removed & Brown from Cloth Vinyl Leather	No Certification-Expired/
Length Ladder Certification Pump: Manufacture: How Operable: Yes Pump Certification Additional Equip: Tank Si # Of Intakes # Of Discharges Tire Condition: Good Additional Features (Lights, Conditional Features) Exterior: Color White Chassis Minor Dents Scratches Decals: None Have b Interior: Color Faded	Last Tested / Yes-Certification Expires / Model ASF-100-3 No Hours Michold GPM ,000 Yes-Certification Expires / Ze: 750 Gallons Fiberglass Poly Location/Size X X X Location/Size Flat # Generators, Loose Equipment): Plat # Generators, Loose Equipment): Plat # Generators, Loose Equipment): Plat # Generators Body Windows Dings Damage To: Computation door Deen sprayed Have been removed & Brown from Cloth Vinyl Leather	No Certification-Expired/
Length Ladder Certification Pump: Manufacture:	Last Tested / Yes-Certification Expires / Model ASF-100-3 No Hours Nichold GPM 000 Yes-Certification Expires / Ze: 750 Gallons Fiberglass Poly Location/Size X 2 2 2 Location/Size X 2 2 2 Location/Size Flat # Generators, Loose Equipment): Flat # Generators, Loose Equipment): Poly Severe Windows Poly Windows Dings Damage To: Compartment door Brown from Cloth Vinyl Leather Poars Severe Wear on Seat	No Certification-Expired/



City of Okeechobee PROPERTY DISPOSAL REQUEST FORM

Date: 16 APRIL 2019	9 — *		
	tment requesting		to be sold: vices □Admin □Clerk □Finance
Property ID: En	gine 5	A	Asset ID: 01908
Reason for Dispos Surplus		ĺ	□Other:
Brief description of Building / Trailor	of item: (Please be sure □Bus	to fill out the Fire	the cooresponding form) e Apparatus
Make/Brand:	INDIANA FIRE AP	PARATU	S Notes:
Model:	ALERT 2TM		1980 GMC CHASIS DETROIT DIESEL MOTOR
Year:	1980		HALE FIRE PUMP
Serial Number:	31982		
Current Condition	: FAIR/POOR		
Estimated Value a Estimated Value a			\$ 31209.00 \$ 5000.00
hereby request approv	val to dispose of the	above lis	sted item/s via:
GovDeals.com Au	action Site	Other:	DONATE TO VOL. DEPT.
Department Head			16 APRIL 2019 Date submitted
Approved this da	ay of	20	1
			City Administrator

200
3
4
11
7
_
4-
III
(5
\simeq
\sim
- PAGE 10 OF 12
C
Ž
=
-
-
=
2
~
4
5
30
EGUI
REGUL
REGUL
- REGULAR MEETING
9 - REGUL
119 - REGUL
019 - REGUL
2019 - REGUL
. 2019 - Regul
5. 2019 - REGUL
Y 5. 2019 - REGUL
RY 5. 2019 - REGUL
ARY 5. 2019 - REGUI
UARY 5. 2019 - REGUI
RUARY 5, 2019 - REGUI
BRUARY 5, 2019 - REGUI
EBRUARY 5, 2019 - REGUI
FEBRUARY 5, 2019 - REGUI

			I EDNUMINI VI EV	
	AGENDA	noo	COUNCIL ACTION - DISCUSSION - VOTE	11
NEW E	NEW BUSINESS CONTINUED E. Motion to approve expenditures in the amount of \$13,120.56 for repairs to the Public Works John Deere tractor/Alamo arm mower - Public Works Director Allen (Exhibit 6).	Council Member Clark moved to approve expenditures in the amount of \$13,120.56 [to Everglades Farm Equipment of Okeechobee] for repairs to the Public Works John Deere tractor/Alamo arm mower; seconded by Council Member Keefe. There was a brief discussion on this item.	expenditures in the amount of \$13,7 Vorks John Deere tractor/Alamo arm is item.	120.56 [to Everglades Farm Equipment mower; seconded by Council Member
			VOTE:	
	,	Watford – Yea Jarriel – Yea	Abney – Yea Keefe – Yea	CLARK – YEA Motion Carried.
ıı.'	Motion to dispose of obsolete and surplus equipment that is no longer needed by the City - Public Works Director Allen (Exhibit 7).	Council Member Keefe moved to dispose of obsolete and surplus equipment that is no longer needed by the City; seconded by Council Member Clark. Items to be disposed are as follows: a 2000 Ford F-150 4.36L V8 truck; a Enmet CAS-90R Gas Detector, a Ajax 1-¼ ton Tire Jack; a Ajax 2-½ ton Air Jack; a Hein Werner Transmission Jack; a Peerless Auto Engine Analyzer, a Sun 2W227 Automotive Test kit; a Johnson Outboard Motor; a Bennett 3915 Gas Pump; a Mikasa MVC90A Compactor; a Detroit Diesel 574-30 Generator; a GMC Firetruck Engine 5.	of obsolete and surplus equipmen is to be disposed are as follows; a 20 Tire Jack, a Ajax 2-½ ton Air Jack; V227 Automotive Test kit, a Johnsor Detroit Diesel 574-30 Generator; a G	t that is no longer needed by the City; 100 Ford F-150 4.36L V8 truck; a Enmet; a Hein Werner Transmission Jack; a noutboard Motor; a Bennett 3915 Gas MC Firetruck Engine 5.
			VOTE:	
		Watford – Yea Jarriel – Yea	ABNEY – YEA KEEFE – YEA	CLARK – YEA MOTION CARRIED.
	Motion to approve Addendum No. 2 to the contract for landscape maintenance with JMC Landscaping Services, Inc. to include landscape services of Centennial Park - Public Works Director Allen (Exhibit 8).	Council Member Jarriel moved to approve Addendum No. 2 to the contract for landscape maintenance with JMC Landscaping Services, Inc. [Bid No. PW 01-10-01-16] to include landscape services of Centennial Park [in the amount of \$550.00 per month/\$6,600.00 annually]; seconded by Council Member Clark. There was a brief discussion on this item.	ve Addendum No. 2 to the contract 1-10-01-16] to include landscape ser]; seconded by Council Member Cla	for landscape maintenance with JMC vices of Centennial Park [in the amount rk. There was a brief discussion on this
			VOTE:	
		Watford – Yea Jarriel – Yea	ABNEY – YEA KEEFE – YEA	CLARK – YEA Motion Carried.
	Consider a Temporary Street Closing Application, submitted by Okeechobee Main Street for the Annual Top of the Lake Art Festival, to close the 300 block of Southwest Park Street between Southwest 3rd Avenue and Southwest 4th Avenue and to close Southwest 3rd Avenue and Southwest 4th Avenue between North and South Park Streets, beginning on Friday, February 8, 2019, at 5:00 P.M. and	Council Member Abney moved to approve the Temporary Street Closing Application submitted by Okeechobee Main Street for the Annual Top of the Lake Art Festival, to close the 300 block of Southwest Park Street between Southwest 3 rd and 4 th Avenues and to close Southwest 3 rd and 4 th Avenues between North and South Park Streets, beginning on Friday, February 8, 2019, at 5:00 P.M. and re-opening on Sunday, February 10, 2019, at 5:00 P.M.; seconded by Council Member Clark.	s the Temporary Street Closing Appl Art Festival, to close the 300 bloc ise Southwest 3 rd and 4 th Avenues L at 5:00 P.M. and re-opening on Sun	ication submitted by Okeechobee Main ck of Southwest Park Street between setween North and South Park Streets, iday, February 10, 2019, at 5:00 P.M.;
	re-opening on Sunday, February 10, 2019, at 5:00 P.M City Attorney		VOTE:	
	(Exhibit 9).	Watford – Yea Jarriel – Yea	Abney – Yea Keefe – Yea	CLARK – YEA MOTION CARRIED.



City of Okeechobee Memo

Date: for July 7 meeting

TO: Mayor and City Council

FR: Admin Marco Montes De Oca and India Riedel, Finance Dept

RE: PRM Group Health Insurance

The City's current premium structure for plan 0727:

Employee Only \$ 850.70 Empl & Spouse \$2,123.81 Empl & child(ren) \$1,698.25 Empl Family \$2,708.95

The City's' claim experience has significantly improved from the prior 3 - 5 years. The medical claims this year did not include any large claims (i.e. \$150,000 or more) which can severely impact an entity our size.

The PRM Group has an overall increase of 5.5%, with the application of city's claims experience rating the City's increase in premium being presented is 4.5% increase. The fiscal impact based on the number of employees equates to a \$31,695.84 for the renewal.

The city is continuing to take a long term approach regarding the health of its employees by continuing the current benefits including the Clinic. (Request on agenda for continuation for the next 2 years).

Current plan, 0727

•	Premium	City Cost Per Employee per Month	Deduction per Employee Pay Check
Employee Only	\$888.98	\$888.98	\$0.00
Add'l for Spouse	\$1,294.88	\$150.00	\$528.41
Add'l for Child (ern)	\$861.96	\$150.00	\$328.60
Add'l for Family	\$1,941.87	\$150.00	\$827.02

Affordable Care Act required option, 05901

Anoruane care nee	Premium	City Cost Per Employee per Month	Deduction per Employee Pay Check
Employee Only	\$699.52	\$699.52	\$0.00
Add'I for Spouse	\$1,046.83	\$150.00	\$413.93
Add'I for Child (ern)	\$696.85	\$150.00	\$252.40
Add'l for Family	\$1,527.96	\$150.00	\$635.99

Public Risk Management of Florida

Medical Plan Designs

Effective 10/01/2020 - 09/30/2021

Summary of Popofits for Covered Services		PluoOntions
Summary of Benefits for Covered Services	BlueChoice	BlueOptions
Per Benefit Period (BPM)	0727	05901
Financial Features		
Deductible (DED) (Per Person/Family Agg)		
In-Network	\$500 / \$1,500	\$2,000 / Not Applicable
Out-of-Network	Combined with In-Network	\$6,000 / Not Applicable
Coinsurance (Member Responsibility)		
In-Network	20%	50%
Out-of-Network	40%	50%
	Includes DED, Coinsurance,	Includes DED, Coinsurance,
Out of Pocket Maximum	Copayments and Prescription	Copayments and Prescription
	Drugs	Drugs
In-Network	\$1,500 / \$4,500	\$6,350 / \$12,700
Out-of-Network Office Services	Combined with In-Network	\$12,800 / \$25,600
Physician Office Services		
Primary Care Physician	\$15	\$35
Specialist	\$15 \$15	\$35 \$75
Convenient Care	\$15	\$75 \$35
Teladoc	\$15	\$35
	40% after DED	50% after DED
Out-of-Network	Teladoc - N/A	Teladoc - N/A
Maternity (Cost Share for initial visit only)		
Primary Care Physician	\$15	\$35
Specialist	\$15	\$75
Out-of-Network	40% after DED	50% aftter DED
Allergy Injections (per visit)		
Primary Care Physician	\$5 *F	\$10
Specialist Out of Naturals	\$5	\$10
Out-of-Network	40% after DED	50% after DED
Advanced Imaging Services (AIS) (MRI,MRA,PET,CT,Nuclear Med) In-Network	\$15	50% aftter DED
Out-of-Network	40% after DED	50% aftter DED
Preventive Care	40% aller DED	30 % aillei DED
Routine Adult & Child Preventive Services, Wellness Services, and		
Immunizations		
In-Network	\$0	\$0
Out-of-Network	40%	50%
Mammograms		
In-Network	\$0	\$0
Out-of-Network	\$0	\$0
Colonoscopy (Routine for age 50+ then frequency schedule applies)		
In-Network	\$0	\$0
Out-of-Network	40%	\$0
Emergency Medical Care		
Urgent Care Centers (UCC)	ф1 Г	Ф7 Е
In-Network Out-of-Network	\$15 \$15	\$75 \$75
Emergency Room Facility Services (per visit)	\$10	۵۱۵
In-Network	20% after DED	50% after DED
Out-of-Network	20% after DED	50% after DED
Ambulance Services	2070 UNION DED	5070 dilloi DED
In-Network	20% after DED	50% after DED
Out-of-Network	20% after In-Network DED	50% after In-Ntwk DED
		2 -2-

Summary of Benefits for Covered Services	BlueChoice	BlueOptions
Per Benefit Period (BPM)	0727	05901
Outpatient Diagnostic Services		
Independent Diagnostic Testing Facility Services (per visit) (e.g. X-		
rays)(Includes Provider Services) In-Network -Diagnostic Services (except AIS)	\$ 15	\$50
In-Network - Advanced Imaging Services (AIS)(MRI, MRA, PET, CT,	\$15 \$15	\$200
Nuclear Med.)		
Out-of-Network Independent Clinical Lab (e.g. Blood Work)	40% after DED	50% after DED
In-Network	20%	\$0
Out-of-Network Outpatient Hospital Facility Services (per visit) (e.g. Blood Work and X-	40%	50% aftter DED
rays)		
In-Network	20% after DED	Option 1 - \$300 Option 2 - \$400
Out-of-Network	40% after DED	50% after DED
Hospital/Surgical		
Ambulatory Surgical Center Facility (ASC) In-Network	20% after DED	50% after DED
Out-of-Network	40% after DED	50% after DED
Outpatient Hospital Facility Services (per visit) Therapy Services		
In-Network	20% after DED	Option 1 - \$80
Out-of-Network	40% after DED	Option 2 - \$90 50% after DED
All other Services	40% ditel DED	50% ditei DED
In-Network	20% after DED	Option 1 - \$300
Out-of-Network	40% after DED	Option 2 - \$400 50% after DED
Inpatient Hospital Facility and Rehabilitation Services (per admit)		
In-Network	20% after DED	Option 1 - \$2,000 Option 2 - \$3,000
Out-of-Network	\$300 PAD, then 40% after DED	50% after DED
Mental Health/Substance Dependency		
Inpatient Hospitalization Facility Services (per admit)		Option 1 - \$2,000
In-Network	20% after DED	Option 2 - \$3,000
Out-of-Network	\$300 PAD, then 40% after DED	50% after DED
Outpatient Hospitalization Facility Service (per visit)		
In-Network	20% after DED	Option 1 - \$300 Option 2 - \$400
Out-of-Network	40% after DED	50% after DED
Emergency Room Facility Services (per visit) In-Network	200/ often DED	FOOV offer DED
Out-of-Network	20% after DED 20% after DED	50% after DED 50% after DED
Provider Services at Hospital		
Primary Care Physician / Specialist Out-of-Network	20% after DED 40% after DED	\$0 50% after In-Ntwk DED
Provider Services at ER	1070 dittor DED	50% ditor in 14th BEB
Primary Care Physician / Specialist Out-of-Network	20% after DED	\$0 50% after In-Ntwk DED
Provider Services at Locations other than Hospital and ER	20% after DED	50 % after III-NUWK DED
Primary Care Physician / Specialist	\$0	50% after DED
Out-of-Network Outpatient Office Visit	40% after DED	50% after DED
Primary Care Physician/Specialist	\$15	\$35 /\$75
Out-of-Network Provider	40% after DED	50% after DED

Summary of Benefits for Covered Services	BlueChoice	BlueOptions
Per Benefit Period (BPM)	0727	05901
Other Provider Servicers		
Provider Services at Hospital		
In-Network	20% after DED	50% after DED
Out-of-Network	20% after DED	50% after DED
Provider Services at ER		
In-Network	20% after DED	50% after DED
Out-of-Network Radiology, Pathology and Anesthesiology Provider Services at an Ambulatory Surgical Center (ASC)	20% after DED	50% after In-ntwk DED
In-Network	20% after DED	50% after DED
Out-of-Network	40% after DED	50% after DED
Provider Services at Locations other than Office, Hospital and ER		
Primary Care Physician / Specialist	20% after DED	50% after DED
Out-of-Network	40% after DED	50% after DED
Other Special Services		
Combined Outpatient Cardiac Rehabilitation and Occupational, Physical, Speech and Massage Therapies and Spinal Manipulations		
Outpatient Rehabilitation Therapy Center	20% after DED	\$75
Out-of-Network	40% after DED	50% after DED
Outpatient Hospital Facility Services (per visit)	20% after DED	Option 1 - \$80 Option 2 - \$90
Out-of-Network	40% after DED	50% after DED
Durable Medical Equipment, Prosthetics, Orthotics		
In-Network Out-of-Network	20% after DED 40% after DED	20% after DED 50% after DED
Home Health Care	20 Visits	20 Visits
In-Network	20% after DED	50% after DED
Out-of-Network	40% after DED	50% after DED
Hospice LTM		
In-Network	20% after DED	50% after DED
Out-of-Network	40% after DED	50% after DED
Outpatient Therapy and Spinal Manipulations BPM	54 Visits (Includes up to 26 Spinal Manipulations)	35 Visits (Includes up to 26 Spinal Manipulations)
Skilled Nursing Facility BPM	60 Days	60 Days
In-Network	20% after DED	50% after DED
Out-of-Network	40% after DED	50% after DED
Prescription Drug Coverage		
Retail (30 Days) Generic/Preferred Brand/Non-Preferred Brand		
In-Network	\$5/ \$35 /\$35	\$10 / \$60 / \$100
Out-of-Network	50% of Allowance	50% of allowance
Mail Order (90 Days)		
Generic/Preferred Brand/Non-Preferred Brand		
In-Network	\$10/ \$70 /\$70	\$30 / \$180 / \$300
Out-of-Network	50% of Allowance	50% of allowance



City of Okeechobee

Date: for July 7 meeting

To: Marcos Montes De Oca, City Administrator

FR: India Riedel, Finance Department

RE: Extension of Medical Services

Suggested Motion: To approve of the Addendum No. 3, to continue the Contract between the City of Okeechobee and Treasure Coast Medical Associates, Inc. through the extension of the piggyback agreement with Okeechobee County and Treasure Coast Medical Associates, Inc.

Background: The current agreement is a 3 year contract (2017-2020) with allowable 2 years extensions at the continued pricing.

City of Okeechobee ADOPTED 2019/2020 BUDGET

General Fund - 001

Potential EMS / FIRE 2020 BUDGET

DEPARTMENT: FIRE DEPARTMENT (0522)

FIRE & EMS FIRE only PERSONNEL COST: 2020 W/EMS 2019/2020 ADOPTED Proposed EXECUTIVE SALARIES 79,300 79,300 REGULAR SALARIES 776,500 681,500 1200 25,500 1201 HOLIDAY PAY 30,136 1300 OTHER SALARY 15,600 15,600 OVERTIME 51,600 1400 56,600 65,900 1401 OVERTIME PAY/ANNUAL & SICK 77,900 1402 DISPATCHER OVERTIME 6,598 6,500 18,000 1501 VOLUNTEER PAY 18,000 250 250 1510 LONGEVITY/SERVICE INCENTIVE 1540 CAREER EDUCATION 6,850 3,600 70,850 2100 FICA 80,156 2200 RETIREMENT 210,080 190,900 2300 LIFE AND HEALTH INSURANCE 182,900 159,300 2400 WORKERS COMPENSATION 59,050 51,550 UNEMPLOYMENT COMPENSATION \$1,599,920 \$1,420,350 TOTAL PERSONNEL COSTS:

STAI	FFINO	G CHA	NGES

Regular Salaries to remain unchanged

2 paramedics ft positions

Plus 47,500 base for each new paramedic

- Revised June 30, 2020

\$ 95,000.00 Additional Cost \$ 95,000.00

City of Okeechobee ADOPTED 2019/2020 BUDGET

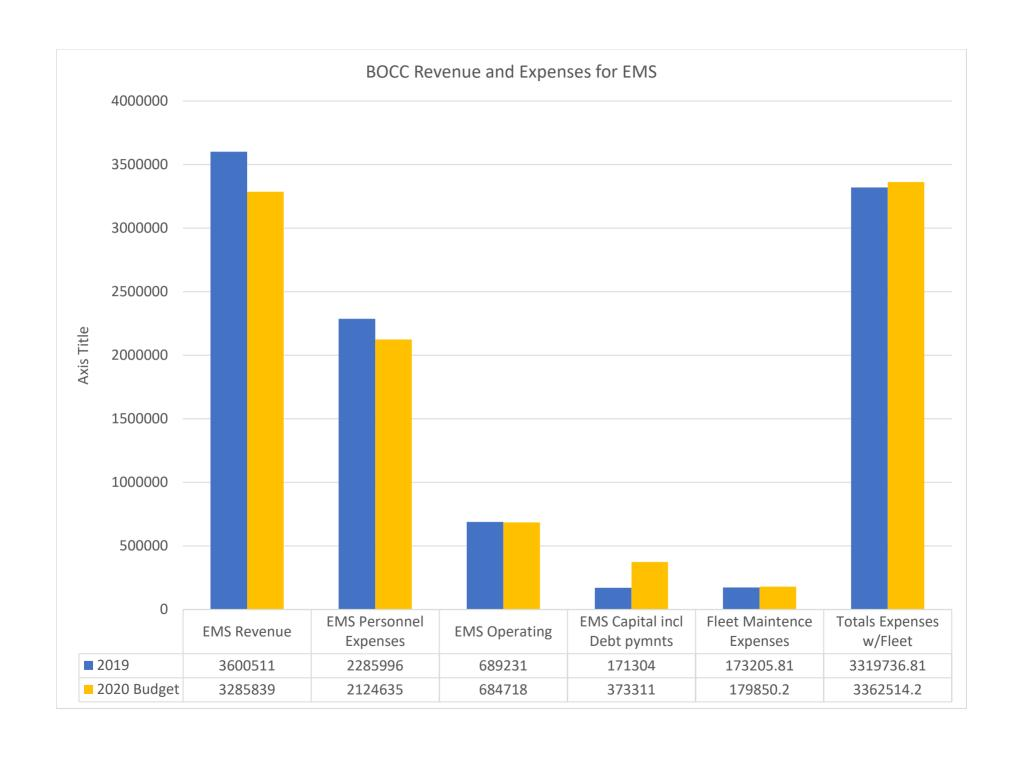
General Fund - 001

DEPARTMENT: FIRE DEPARTMENT (0522)

	UPPLIES & OTHER SERVICES		2020 W/EMS		2019/2020		
			Proposed	ADOPTED			
3100 PROFE	SSIONAL SERVICES (MD)*	\$	12,000	\$	7,800		
3102 PROF S	SERV (PHYS FOR SCBA)	\$	4,000	\$	3,500		
3103 WELLI	NESS PROGRAM (Gym)	\$	3,500	\$	3,000		
3400 OTHER	CONTRACTUAL SERVICES	\$	-	\$	-		
4000 TRAVE	EL AND PER DIEM	\$	2,000	\$	3,200		
4100 COMM	. & FREIGHT	\$	20,000	\$	20,000		
4300 UTILIT	IES	\$	13,000	\$	13,000		
4400 RENTA	LS AND LEASES	\$	2,400	\$	2,400		
4500 INSUR	ANCE	\$	48,500	\$	37,252		
4600 R&M V	EHICLES	\$	40,000	\$	30,000		
4609 R&M E	UILDING & EQUIPMENT	\$	40,000	\$	33,575		
4700 PRINT	NG	\$	600	\$	600		
4901 EDUC	ATION	\$	7,000	\$	11,000		
4902 PUBLIC	C EDUCATION & FIRE PREV.	\$	5,500	\$	4,500		
4903 CODE	ENFORCEMENT	\$	-	\$	-		
4905 TRAIN	ING & MATERIALS	\$	5,000	\$	5,000		
4909 MISCE	LLANEOUS	\$	500	\$	400		
5100 OFFICE	ESUPPLIES	\$	3,000	\$	3,000		
5200 OPERA	TING SUPPLY	\$	30,000	\$	13,000		
5201 FUEL A	AND OIL	\$	14,000	\$	14,000		
5202 OPERA	TING SUPPLIES (TIRES)	\$	5,000	\$	5,000		
5203 UNIFO	RMS/PATCHES	\$	9,500	\$	8,000		
5400 BOOKS	S, PUBLICATIONS, ETC	\$	4,000	\$	4,000		
6400 EQUIP	MENT (\$750 OR MORE)	\$	-	\$	-		
TOTAL SUPPLI	ES AND OTHER SERVICES:	\$	269,500	\$	222,227		

Possible software needed for EMS

medical supplies



Okeechobee County Fire Rescue EMS Calls within the City Limits

Calendar Year	Total Call	Transports	ALS Level Calls	ALS Level Billed	BLS Level Calls	BLS Level Billed	Gross Billing
2017	1244	907	702	\$351,000.00	205	\$82,000.00	\$433,000.00
2018	1182	836	616	\$308,000.00	220	\$88,000.00	\$396,000.00
2019	1228	848	658	\$348,000.00	190	\$76,000.00	\$424,000.00

PaymentMedicaidMedicaidAverageBLSALS\$136.00\$290.00

Payee Mix	Medicaid	Medicare	Private Insurance	Self Pay
Percentage of calls	16.15	52.40	13.06	18.38

City DRAFT EMS Revenue Calculations

Based Upon County Information and Data

Revenues

EMS Projected Billings

Professional Services (collections @ 5% net)	\$	18,836	prof. cost
Total Fire / Medical Calls	\$	1,244	county trans
Actual Data from Okeechobee County	\$	907	72.9%
Average Costs per Transport	\$	477	based on gross
	\$	433,000	gross billings
Projected Net Billings TBD (Medicaid/Medicare	/ir \$	376,710	82%*
*based on data from county	\$	357,875	net rev. est

paid from medicaid/Medicare/insurance combined (16.15%,52.40%,13.06% respectively) self pay excluded from collections (18.38%)

City DRAFT Capital Purchases

Capital Purchases per ambulance Ambulance E-450 \$ 145,000 Life packs \$ 22,000 Equipment \$ 15,000 Misc. \$ 7,500 Radio \$ 8,000 Both Units = \$ 395,000

Summary of Data Presented and Cost Effects Due to Incorporation of EMS within City

Cost Comparisions Based on Raw Numbers

	Overall Fire EMS Budget =	\$	1,869,420	
Dispatch (costs remains for	PD dispatch)	\$	270,370	actual
Estimate of Transports	See Draft Revenue Calculation	\$	· · · · · · · · · · · · · · · · · · ·	see net revenue
emaining Budget Adjusted from actual (rollforward)		\$	157,201	based on typical year
	Sum of Items =	\$	785,446	-
N	let Effect of Implementation of EMS Service	ces = \$	1,083,974	(overall - above items)

If City were to provide EMS services, Residents would no longer pay County EMS Assessment = \$344,000

Summary of Costs and Potential Revenues based on Millage

Overall Budgeted w/ EMS		Curren	t Fire Budget		
\$ 1,869,4	20	\$	1,642,577		
1.0000 Mill = \$292,000.00		Current Millage 7.6018			
			Cha	nge in Millage	Effective Millage
	Net EMS Addition =	\$	226,843	0.7769 UP	8.3787
	Transport Revenue Est. =	\$	(357,875)	(1.2256) DOWN	7.1531
Effective "Assessment" Millag	e County Asmt. No longer Paid =	\$	(344,000)	(1.1781) DOWN	5.9750
		Net Di	rop in Revenue base	d in Millage 1.6268	

July 7, 2020



CITY OF OKEECHOBEE 55 SE THIRD AVENUE OKEECHOBEE, FL 34974

www.cityofokeechobee.com

Office of the City Administrator

Direct Line: 863-763-9812

Phone: (863)763-3372

Okeechobee City Council
Mayor Dowling R. Watford, Jr.
Wes Abney
Monica Clark
Bob Jarriel
Bobby Keefe

Memorandum

Date:

June 30, 2020

To:

Mayor Watford, City Council Members, and City Aftorney

From:

City Administrator Marcos Montes De Oca, P.E.

RE:

Fire Services Topic Requiring Additional Discussion

City/County Referendum Discussion

Stantec Assessment Proposal
County to continue to utilize City Fire Station
City to continue to pay for any employees to be paramedics
(all those that are transferring and leaving)

Establish more detailed performance metrics once program and data can be assessed and presented.

City to cover salaries and benefits for other employees transferred above the seven anticipated.

Pension Discussion and Options

If not vested, pay out or IRA rollover

Those vested – can keep Pension at City and begin new with FRS -or- continue paying into City Pension.

Union Items

Items are pending County Union approval; however, we should state intent to prepare more detail and numbers.

Seniority - Sick and Vacation Accrual/Balances to be transferred

Rank

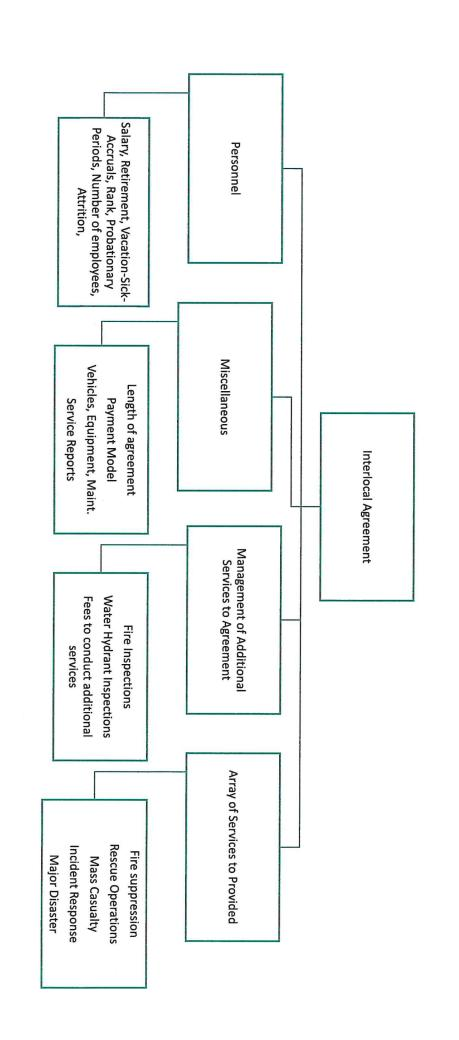
Probationary Period



City-County Fire

June 25, 2020

Discussion



Joint Recommendations for Fire Service Agreement

- Agreement will be based on current services provided by County
- a) Fire suppression
- b) Rescue Operations
- c) Mass Casualty
- d) Incident Response
- e) Major Disaster
- f) Fire Prevention
- City desires to use current County fire assessment rate as basis for fee calculation for the first year
- ယ City to pay to be included in County's current fire assessment rate study being developed to determine the true fire assessment rate for City properties.
- 4 Fees (inspections, etc) will go city to offset costs of services rendered
- Ś Equipment (Fire trucks, bunker gear, etc.) will be provided to County at no cost
- 6. County will maintain vehicles at no charge to City
- City will allow County to store fire reserve apparatus at existing city facility

Joint Recommendations for Fire Service Agreement

- 1. City desires to have a 5 year agreement
- Performance metrics to be determined after software package has been implemented by County
- ζω City would pay for people to attend Paramedic school (current and transferred employees)
- 4 County has proposed taking 7 people (6 Paramedics and 1 inspector)
- S County could take an additional people and use them as attrition presents itself
- 9 City would pay for the additional people until attrition takes place
- City Pension Options:
- Employee could stay in city pension plan or
- Employee could choose to enroll in County plan
- ∞ Process to handle salary, vacation-sick accruals/current balances have been agreed to by both

Union Discussion Points

- 1. Seniority
- 2. Rank
- 3. Probationary Period
- 4. If City and County agrees to proposal, Union still needs to agree to proposal to complete process



JOHN J. FUMERO

CARLYN H. KOWALSKY

MOBILE: (561) 315-4595

MOBILE: (561) 248-3922

E-MAIL:

E-MAIL:

ifumero@nasonyeager.com

ckowalsky@nasonyeager.com

To:

City Council Members

From: Date:

John J. Fumero June 26, 2020

Subject: Legal provisions concerning voter referenda for fire service

This memorandum provides a brief overview of the legal/procedural options available to effectuate the transfer of fire services to Okeechobee County. Florida's constitution provides that transfer of functions to another local government may occur after approval by vote of the electors of both local governments, or as otherwise provided by law. Florida Statutes allows a county to merge services such as fire protection subject to consent by ordinance of the affected municipality.

Some municipalities have opted to hold a referendum (as set forth in the Constitution) all other municipalities have adopted an ordinance authorizing an interlocal agreement in reliance on municipal home rule powers as well as Florida Statutes sections 166.021 and 125.01(q). The pertinent provisions are provided below.

Florida Constitution

SECTION 4. Transfer of powers.—By law or by resolution of the governing bodies of each of the governments affected, any function or power of a county, municipality or special district may be transferred to or contracted to be performed by another county, municipality or special district, after approval by vote of the electors of the transferor and approval by vote of the electors of the transferee, or as otherwise provided by law.

Florida Statutes

125.01 County Powers and duties.—

(1) The legislative and governing body of a county shall have the power to carry on county government. To the extent not inconsistent with general or special law, this power includes, but is not restricted to, the power to:

(q) Establish, and subsequently merge or abolish those created hereunder, municipal service taxing or benefit units for any part or all of the unincorporated area of the county, within which may be provided fire **protection**; law enforcement; beach erosion control; recreation service and facilities; water; alternative water supplies, including, but not limited to, reclaimed water and water from aguifer storage and recovery and desalination systems; streets; sidewalks; street lighting; garbage and trash collection and disposal; waste and sewage collection and disposal; drainage; transportation; indigent health care services; mental health care services; and other essential facilities and municipal services from funds derived from service charges, special assessments, or taxes within such unit only. Subject to the consent by ordinance of the governing body of the **affected municipality** given either annually or for a term of years, the boundaries of a municipal service taxing or benefit unit may include all or part of the boundaries of a municipality. If ad valorem taxes are levied to provide essential facilities and municipal services within the unit, the millage levied on any parcel of property for municipal purposes by all municipal service taxing units and the municipality may not exceed 10 mills. This paragraph authorizes all counties to levy additional taxes, within the limits fixed for municipal purposes, within such municipal service taxing units under the authority of the second sentence of s. 9(b), Art. VII of the State Constitution.

166.021 Municipal Powers.—

- (1) As provided in s. 2(b), Art. VIII of the State Constitution, municipalities shall have the governmental, corporate, and proprietary powers to enable them to conduct municipal government, perform municipal functions, and render municipal services, and may exercise any power for municipal purposes, except when expressly prohibited by law.
- (2) "Municipal purpose" means any activity or power which may be exercised by the state or its political subdivisions.
- (3) The Legislature recognizes that pursuant to the grant of power set forth in s. 2(b), Art. VIII of the State Constitution, the legislative body of each municipality has the power to enact legislation concerning any subject matter upon which the state Legislature may act.

Should you have any questions or comments, please do not hesitate to contact me or Carlyn.



January 14, 2020

Marcos Montes De Oca City Administrator 55 SE 3rd Avenue Okeechobee, FL 34974

Re: FY 2021 Fire & EMS Assessment Study Update with City of Okeechobee - Proposed Agreement

Dear Mr. Montes De Oca:

As requested, I have prepared this proposed Agreement to conduct an update to the County's Fire & EMS Assessment Study (Study), with provisions to include the City of Okeechobee's parcel and cost data in the assessment calculations. The following sections present our proposed approach to the Study and our estimated fees for conducting the Study.

Scope of Services

The Study will include the development of a five year financial plan for the County's Fire & EMS functions, updated Fire & EMS assessment rates by property class, development of Fire & EMS assessments for each parcel, presentation of the preliminary results to County staff and Commission, adjustment as required and documentation of final results in a Draft and Final report. The proposal includes one meeting with City staff for review of the assessment numbers and procedure, as well as one informational workshop for the City's governing board. Costs and services related to including the City of Okeechobee's parcel/property and cost data in the assessment calculations in the event the City merges with the County's fire department are included in this proposal. The study also includes implementation assistance for preparation of the MSBU assessment rolls, attendance of adoption hearings, and further assistance as required.

In the event the County chooses to proceed with implementing the updated Fire & EMS assessment rates, notices to the affected property owners will be required in the form of a first-class mailing. As part of our implementation assistance, we will create the letter and mail merge file notifying the affected property owner and facilitate the process with the mail vendor. A third-party mailing service will need to be engaged in order to process, print, and send to the property owners and the cost of this service is not included in this contract. We have a preferred vendor that would provide this service and require direct payment for services rendered. Our best estimate of the cost is approximately \$19,800 based on the County and City's size (33,000 affected property owners) and three types of letters required (Fire and EMS combined notice, Fire notice only, and EMS notice only).

Cost Proposal

I have developed a detailed Work Plan and Cost Estimate Schedule (Schedule) that presents a detailed description of the tasks and sub-task of the process, the estimated man-hours required by consultant, and



the estimated fees to accomplish the Study. The Schedule is enclosed in the Appendix at the end of this proposal and it shows a total proposed fee of \$8,267 inclusive of out-of-pocket expenses.

It is our practice to invoice monthly based upon the percentage of each task completed. To the extent that additional presentations, meetings, analysis, or any other services are requested by the City that are beyond the scope identified in the above referenced Schedule, they will be completed based upon the necessary time and the hourly rates identified within the Schedule.

Schedule

Based upon our prior experience with the County, we have identified the proposed schedule for of this project

- January February 2020 Engage with Stantec to proceed with the Assessment Study, provide FY 2020 adopted budget, projected capital needs, most current property database, final assessment rolls, and Incident/Call reports
- March April Prepare preliminary financial projections and assessment rate calculations
- April June 2020 Update analysis with proposed FY 2021 budget and projected capital needs
- June 2020 Update assessment roll calculations with June 2020 property data update
- June 2020 Provide draft report and preliminary assessment calculations
- June August 2020 Finalize analysis with budget revisions and property data refinements.
 Present to BoCC, City of Okeechobee, and attend adoption hearings
- September 2020 Deliver final assessment databases to the County for submission to tax collector

Conclusion

We are delighted to have the opportunity to present this proposal to you. Please review and if there are any questions or concerns feel free to reach out to me. We have prepared this letter to serve as a short-form agreement in the event the City wishes to immediately proceed with this study. If the terms of this proposal are acceptable, please affix the appropriate signature on the following page and return a copy (a digital scan emailed to me or facsimile will be acceptable) to us for our files. If you have any questions or would like to discuss this proposal, please do not hesitate to call me at (904) 907-5256. Again, it has been a pleasure to meet you and your staff, and we look forward to the opportunity to work together providing you and the City with the extraordinary vision that this process provides.

Very truly yours,

Andrew Burnham Vice President

andrew.burnham@stantec.com
Stantec Consulting Services Inc.
777 S. Harbour Island Roylovard Suit

777 S Harbour Island Boulevard Suite 600

Cef. 18

Tampa FL 33602-5729

Enclosures



If the terms of this proposal are acceptable, please affix the appropriate signature below and return a copy (digital scan or facsimile will be acceptable) to us for our files:

Accepted by the City of Okeechobee:	Accepted by Stantec Consulting Services Inc.
Signature	Signature
	Andrew Burnham
Name	Name
	Vice President
Title	Title
	1/14/2020
Date	Date



Stantec

City of Okeechobee

FY 2020-21 Fire & EMS Assessment Study Update with Inclusion of City of Okeechobee In Fee Calculation

Project Work Plan and Fee Estimate

		Estimated Labor-Hours					
	Project Tasks	Project Manager	QA/QC Advisor	Project Consultant	Project Analyst	Project Admin	Total Project
	Rates :	\$265	\$265	\$210	\$120	\$85	
Task 1 a.	Initiate the Project, Obtain and Review Relevant Data Prepare initial data request list and detailed critical path schedule, perform job set up activities, and establish project monitoring and control responsibilities				0	0	
b.	Conduct kick-off conference call with County staff to confirm study objectives, identify fiscal objectives, establish communication protocols, discuss approach, establish schedule, provide data request, and discuss forecasting						
c.	methods and modeling Gather and review items from initial data request list.		0 0		0	0	
Task 2 a.	Calculation of Fire & EMS Assessments with Inclusion of City of Okeechobee in Fee Calculation Prepare the Fire & EMS Assessment models utilizing the most current adopted or proposed Budget, the certified property data and tax rolls for FY 2020, as well as the most recent 3-years of call/incident data provided by the County's NFIRS system						
ь.	Conduct Internal Review with Project team to review preliminary results	2	1	3	1 7	0	10
c.	Conduct Internal Neview Will Project team to review preliminary results	1 2				0	1
d.	Make adjustments based upon interactive work session	"			1	0	
е.	Update assessment models with preliminary FY 2021 budget, financial projections, and June 2020 property data		"			U	
٠.	update	1	0	3	2	0	
f.	Conduct Internal Review with Project team to review preliminary results	0	0	0	0	0	ă.
9	Conduct Second Interactive Work Session with County Staff & Management to review updated model results	0	0		o	0	
Task 3	Review Results with County Management, County Commission, and City of Okeechobee						
a.	Prepare and deliver Draft Report for County Staff & Management review	0	0	0	0	0	
C.	Prepare presentation for Commission workshop, provide to County staff for review, adjust accordingly	0	0	0	0	0	
d.	Present the results of the analysis to Commission in a workshop Make adjustments based upon first Commission workshop	0	0	0	0	0	
e. f.		0	0	0	0	0	
	Attend meeting with City of Okeechobee Management and Staff to review results Make Adjustments and deliver Final Report	4	0	4	4	0	1
g. h.	Attend informational workshop at City of Okeechobee	4	0	0	0 4	0	1:
Task4	Implementation Assistance						
a.	Attend Initial Resolution Adoption/Public Hearing	0	0	0	ا	0	
Ь.	Develop required First Class Mail Notice and create mail merge database	0	0	0	ا م	0	
c.	Coordinate the mail merge of the above referenced Notice of Hearing with Mail Contractor	0	آ آ	٥	0	0	ì
d.	Conduct First Class Mailing of Notice of Hearing	0	ه ا	0	٥	0	
e.	Attend Final Resolution Adoption/Public Hearing	Conta	i mailing sar	visa ta ba a	aid directly fro	om Ciby to M	andae .
f.	Assist in preparation of final assessment rolls for certification to the Tax Collector		0	VICE to be p	l all directly in	on city to ve	11001
g.	Contingency for follow-up analysis, adjustments, and consultation	ō	ő	o	o	ō	Ċ
UBTOTA	LESTIMATED MAN-HOURS	11		14	15	0	10
	L ESTIMATED CONSULTING FEE	\$ 2,915	\$ -	\$ 2,940	\$ 1,800	\$ -	\$ 7,655 \$ 612
Marie San San	STIMATED CONSULTING FEE	CANADA NA	CONTRACTOR OF THE PARTY OF THE			VIII 250	\$ 8,267



PROFESSIONAL SERVICES TERMS AND CONDITIONS

The following Terms and Conditions are attached to and form part of a proposal for services to be performed by Consultant and together, when the CLIENT authorizes Consultant to proceed with the services, constitute the AGREEMENT. Consultant means the Stantec entity issuing the Proposal.

DESCRIPTION OF WORK: Consultant shall render the services described in the Proposal (hereinafter called the "SERVICES") to the CLIENT.

DESCRIPTION OF CLIENT: The CLIENT confirms and agrees that the CLIENT has authority to enter into this AGREEMENT on its own behalf and on behalf of all parties related to the CLIENT who may have an interest in the PROJECT.

TERMS AND CONDITIONS: No terms, conditions, understandings, or agreements purporting to modify or vary these Terms and Conditions shall be binding unless hereafter made in writing and signed by the CLIENT and Consultant. In the event of any conflict between the Proposal and these Terms and Conditions, these Terms and Conditions shall take precedence. This AGREEMENT supercedes all previous agreements, arrangements or understandings between the parties whether written or oral in connection with or incidental to the PROJECT

COMPENSATION: Payment is due to Consultant upon receipt of invoice. Failure to make any payment when due is a material breach of this AGREEMENT and will entitle Consultant, at its option, to suspend or terminate this AGREEMENT and the provision of the SERVICES. Interest will accrue on accounts overdue by 30 days at the lesser of 1.5 percent per month (18 percent per annum) or the maximum legal rate of interest. Unless otherwise noted, the fees in this agreement do not include any value added, sales, or other taxes that may be applied by Government on fees for services. Such taxes will be added to all invoices as required,

NOTICES: Each party shall designate a representative who is authorized to act on behalf of that party. All notices, consents, and approvals required to be given hereunder shall be in writing and shall be given to the representatives of each party.

TERMINATION: Either party may terminate the AGREEMENT without cause upon thirty (30) days notice in writing. If either party breaches the AGREEMENT and fails to remedy such breach within seven (7) days of notice to do so by the non-defaulting party, the non-defaulting party may immediately terminate the Agreement. Non-payment by the CLIENT of Consultant's invoices within 30 days of Consultant rendering same is agreed to constitute a material breach and, upon written notice as prescribed above, the duties, obligations and responsibilities of Consultant are terminated. On termination by either party, the CLIENT shall forthwith pay Consultant all fees and charges for the SERVICES provided to the effective date of termination.

ENVIRONMENTAL: Except as specifically described in this AGREEMENT, Consultant's field investigation, laboratory testing and engineering recommendations will not address or evaluate pollution of soil or pollution of groundwater.

PROFESSIONAL RESPONSIBILITY: In performing the SERVICES, Consultant will provide and exercise the standard of care, skill and diligence required by customarily accepted professional practices normally provided in the performance of the SERVICES at the time and the location in which the SERVICES were performed.

LIMITATION OF LIABILITY: The CLIENT releases Consultant from any liability and agrees to defend, indemnify and hold Consultant harmless from any and all claims, damages, losses, and/or expenses, direct and indirect, or consequential damages, including but not limited to attorney's fees and charges and court and arbitration costs, arising out of, or claimed to arise out of, the performance of the SERVICES, excepting liability arising from the sole negligence of Consultant. It is further agreed that the total amount of all claims the CLIENT may have against Consultant under this AGREEMENT, including but not limited to claims for negligence, negligent misrepresentation and/or breach of contract, shall be strictly limited to the lesser of professional fees paid to Consultant for the SERVICES or \$50,000.00. No claim may be brought against Consultant more than two (2) years after the cause of action arose. As the CLIENT's sole and exclusive remedy under this AGREEMENT any claim, demand or suit shall be directed and/or asserted only against Consultant and not against any of Consultant's employees, officers or directors.

Consultant's liability with respect to any claims arising out of this AGREEMENT shall be absolutely limited to direct damages arising out of the SERVICES and Consultant shall bear no liability whatsoever for any consequential loss, injury or damage incurred by the CLIENT, including but not limited to claims for loss of use, loss of profits and/or loss of markets.

INDEMNITY FOR MOLD CLAIMS: It is understood by the parties that existing or constructed buildings may contain mold substances that can present health hazards and result in bodily injury, properly damage and/or necessary remedial measures. If, during performance of the SERVICES, Consultant knowingly encounters any such substances, Consultant shall notify the CLIENT and, without liability for consequential or any other damages, suspend performance of services until the CLIENT retains a qualified specialist to abate and/or remove the mold substances. The CLIENT agrees to release and waive all claims, including consequential damages, against Consultant, its subconsultants and their officers, directors and employees arising from or in any way connected with the existence of mold on or about the project site whether during or after completion of the SERVICES. The CLIENT further agrees to indemnify and hold Consultant harmless from and against all claims, costs, liabilities and damages, including reasonable attorneys' fees and costs, arising in any way from the existence of mold on the project site whether during or after completion of the SERVICES, except for those claims, liabilities, costs or damages caused by the sole gross negligence and/or knowing or willful misconduct of Consultant. Consultant and the CLIENT waive all rights against each other for mold damages to the extent that such damages sustained by either party are covered by insurance.

DOCUMENTS: All of the documents prepared by or on behalf of Consultant in connection with the PROJECT are instruments of service for the execution of the PROJECT. Consultant retains the property and copyright in these documents, whether the PROJECT is executed or not. These documents may not be used for any other purpose without the prior written consent of Consultant. In the event Consultant's documents are subsequently reused or modified in any material respect without the prior consent of Consultant, the CLIENT agrees to defend, hold harmless and indemnify Consultant from any claims advanced on account of said reuse or modification.



PROFESSIONAL SERVICES TERMS AND CONDITIONS

Any document produced by Consultant in relation to the Services is intended for the sole use of Client. The documents may not be relied upon by any other party without the express written consent of Consultant, which may be withheld at Consultant's discretion. Any such consent will provide no greater rights to the third party than those held by the Client under the contract, and will only be authorized pursuant to the conditions of Consultant's standard form reliance letter.

Consultant cannot guarantee the authenticity, integrity or completeness of data files supplied in electronic format ("Electronic Files"). CLIENT shall release, indemnify and hold Consultant, its officers, employees, Consultant's and agents harmless from any claims or damages arising from the use of Electronic Files. Electronic files will not contain stamps or seals, remain the property of Consultant, are not to be used for any purpose other than that for which they were transmitted, and are not to be retransmitted to a third party without Consultant's written consent.

FIELD SERVICES: Consultant shall not be responsible for construction means, methods, techniques, sequences or procedures, or for safety precautions and programs in connection with work on the PROJECT, and shall not be responsible for any contractor's failure to carry out the work in accordance with the contract documents. Consultant shall not be responsible for the acts or omissions of any contractor, subcontractor, any of their agents or employees, or any other persons performing any of the work in connection with the PROJECT. Consultant shall not be the prime contractor or similar under any occupational health and safety legislation.

GOVERNING LAW/COMPLIANCE WITH LAWS: The AGREEMENT shall be governed, construed and enforced in accordance with the laws of the jurisdiction in which the majority of the SERVICES are performed. Consultant shall observe and comply with all applicable laws, continue to provide equal employment opportunity to all qualified persons, and to recruit, hire, train, promote and compensate persons in all jobs without regard to race, color, religion, sex, age, disability or national origin or any other basis prohibited by applicable laws.

DISPUTE RESOLUTION: If requested in writing by either the CLIENT or Consultant, the CLIENT and Consultant shall attempt to resolve any dispute between them arising out of or in connection with this AGREEMENT by entering into structured non-binding negotiations with the assistance of a mediator on a without prejudice basis. The mediator shall be appointed by agreement of the parties. If a dispute cannot be settled within a period of thirty (30) calendar days with the mediator, if mutually agreed, the dispute shall be referred to arbitration pursuant to laws of the jurisdiction in which the majority of the SERVICES are performed or elsewhere by mutual agreement.

ASSIGNMENT: The CLIENT and Consultant shall not, without the prior written consent of the other party, assign the benefit or in any way transfer the obligations under these Terms and Conditions or any part hereof.

SEVERABILITY: If any term, condition or covenant of the AGREEMENT is held by a court of competent jurisdiction to be invalid, void, or unenforceable, the remaining provisions of the AGREEMENT shall be binding on the CLIENT and Consultant.

FLORIDA CONTRACTS: PURSUANT TO FLORIDA STATUTES CHAPTER 558.0035 AN INDIVIDUAL EMPLOYEE OR AGENT MAY NOT BE HELD INDIVIDUALLY LIABLE FOR DAMAGES RESULTING FROM NEGLIGENCE.





PROFESSIONAL SERVICES TERMS AND CONDITIONS

Independent Municipal Advisor Exemption

January 14, 2020

The City of Okeechobee is aware of the "Municipal Advisor Rule" of the Securities and Exchange Commission and the "independent municipal advisor" exemption from the definition of "advice." City of Okeechobee hereby notifies Stantec Consulting Services Inc. that it wishes them to continue to provide recommendations on user fees and financial forecasting related to the issuance of municipal securities. City of Okeechobee is represented by the firm of [insert name of municipal advisor], which it has retained to, among other things, assist City of Okeechobee in evaluating any and all of such recommendations. City of Okeechobee will rely on [municipal advisor] for advice. Therefore, City of Okeechobee understands that Stantec Consulting Services Inc. is not a municipal advisor and is not subject to the fiduciary duty established in Section 15B(c)(1) of the Securities and Exchange Act. This certificate may be relied upon until December 31, 2020. Stantec Consulting Services Inc. understands that it must also send a copy of this certificate to the [municipal advisor].